# Guide to Wisconsin Hook and Line Fishing Regulations 2004-2005

Effective April 1, 2004 through March 31, 2005

WISCONSIN ANGLERS

Who are we?

Where do we fish?

What do we catch?

(see back)



Wisconsin Department of Natural Resources Bureau of Fisheries Management and Habitat Protection



# How to use this pamphlet

Enjoy your fishing, but be sure you know the rules!

#### To use this pamphlet, follow these steps:

**Restrictions:** Be familiar with the Statewide Fishing Restrictions on pages 6-9.

**Trout waters:** If you plan to fish for trout, please see separate trout regulations pamphlet, *Wisconsin 2004-2005 Trout Fishing Regulations and Guide*, available from your license distributor, County Clerk, or any DNR Service Center.

**Special regulations:** Check for special regulations on the water you will be fishing in the section entitled **Special Regulations-Listed by County** beginning on page 17.

**Great Lakes and Boundary Waters:** If you are planning to fish on the Great Lakes, their tributaries, or waters bordering other states, check the appropriate tables on pages 48-61.

**Statewide rules:** If the water you will be fishing is not found in the **Special Regulations-Listed by County** and is not a Great Lake or boundary water, statewide rules apply. See General Inland Waters table on pages 48-49.

**Free Fishing Weekend**—June 5-6, 2004. Every year, the first consecutive Saturday and Sunday in June is designated as Free Fishing Weekend throughout the state of Wisconsin. Residents and nonresidents of all ages can fish without a fishing license (and trout stamps) over these two days. However, all other fishing regulations (length limits, bag limits, etc.) apply.



Purchase your license on-line at: www.dnr.state.wi.us

Call 1-877-945-4236

The Wisconsin Department of Natural Resources provides equal opportunity in its employment, programs, services and functions under an Affirmative Action Plan. If you have any questions, please write to Equal Opportunity Office, Department of the Interior, Washington, D.C. 20240. This publication is available in alternate format upon request. Please call (608) 267-7498 for additional information.

Cover photo by stammphoto.com llc. @Doug Stamm, 1999

# **Table of Contents**

Summary of Major Regulations Changes for 2004-2005	
Fishing Licenses, Stamps, and Tags	
Statewide Fishing Restrictions	6
General Information	
Anglers' Club	9
Artificial Lures	9
Boating Information	9
Camping	10
Catch and Release	10
Clamming	10
Crayfish	10
Endangered and Threatened Species	10
Frogs and Turtles	11
Game Fish, Rough Fish, and Minnows; Definitions	12
Health Advisories	12
Ice Fishing	13
Measuring Fish	13
Minnow Regulations	13
Motor Trolling	14
Native American Reservations	14
Panfish	14
Public Access	14
Record Fish	15
Refuges, Fish	16
Residency, Establishing	16
Rough Fish	16
Tagged Fish	16
Urban Fishing	16
Warden Authority	17
Special Regulations - Listed by County	17
Season, Length Limit, and Bag Limit Tables	
General Inland Waters	48
Wisconsin-Michigan Boundary Waters	50
Wisconsin-Minnesota Boundary Waters	52
Wisconsin-Iowa Boundary Waters	54
Tributary Streams to Green Bay and Lake Michigan	
Lake Michigan	
Lake Superior	60
New Fees Invested in Wisconsin Fisheries	62

# For fishing information or regulation updates, visit www.fishingwisconsin.org

\*\* This pamphlet is an interpretive summary of Wisconsin's fishing laws and regulations. For complete fishing laws and regulations, consult the Wisconsin Administrative Code of the Department of Natural Resources.

# Summary of Major Regulation Changes for 2004-2005

**Season closure date change** - The closing date for the general inland hook and line fishing season, rough fish spearing, and hook and line seasons on the Great Lakes and tributaries has been changed from March 1 to the first Sunday in March.

Lake sturgeon fishing is now restricted to waters specifically named in the regulation tables (pp 48-61). All other waters are closed to lake sturgeon fishing.

Other 2004-2005 regulation changes of more local significance are listed in the section entitled **Special Regulations - Listed by County** and are *italicized*.

The regulations in this pamphlet are effective April 1, 2004 through March 31, 2005. We welcome your suggestions on how to improve this pamphlet! Please send ideas to: WDNR, Fisheries Management and Habitat Protection, FH/3, P. O. Box 7921, Madison, WI 53707-7921

# Fishing Licenses, Stamps, and Tags

Wisconsin residents who are 16 years old or older need a fishing license to fish in any waters of the state. Residents need a fishing license to take rough fish by hand or to spear fish where allowed. Residents do not need a fishing license to take smelt, rough fish, or minnows with nets, traps, and seines of legal size. (Obtain the 2004-2005 Wisconsin Spearing and Netting Regulations for additional spearing and netting regulations).

Nonresidents who are 16 or older need a nonresident fishing license to fish in Wisconsin waters with hook and line. Nonresidents also need a fishing license to take smelt, spear fish, or to take rough fish and minnows using nets and seines of legal size. Nonresidents may not sell minnows or smelt. Nonresidents need a fishing license to take rough fish by hand or to spear fish where allowed.

Fishing licenses are sold at DNR Service Centers, some county clerk offices, and at many bait shops, sporting goods stores, and marinas. Groups of disabled persons on fishing excursions conducted by nonprofit organizations may not need fishing licenses. Contact the WDNR Bureau of Customer Service and Licensing, (608) 266-2621 for more information.

All annual licenses are valid from April 1, 2004 through March 31, 2005

- Resident individual (annual) fishing license—Fee \$17.00
- Resident combination (husband and wife) license—Fee \$29.00. Issued to a legally married husband and wife who meet residency requirements.
- Resident sports license—Fee \$45.00. This license allows for fishing and hunting of small game and gun deer.
- Resident and nonresident junior sports license (12 to 17 years) Fee \$35.00
- Resident conservation patron license—Fee \$140 (Nonresident fee \$600). This license serves as a substitute for separate licenses and stamps for annual fishing, inland trout fishing, Great Lakes trout and salmon fishing, hunting small game, turkey, pheasant, deer, waterfowl, archer hunting, and trapping. (trapping for residents only). You also receive an admission sticker for state parks, state forests and state trails, and a one-year subscription to Wisconsin Natural Resources magazine.
- Resident and nonresident junior conservation patron license (12-17 years) Fee \$75.00
- Resident reduced- rate fishing license—Fee \$7.00. Required of anglers 16 and 17 years of age and anglers 65 years of age and older. Residents born before January 1, 1927 do not need a fishing license. Simply carry proof of age when fishing. Nonresident senior citizens must purchase a regular nonresident license.

- Resident annual fishing licenses for the disabled —Fee \$7.00. Anglers must provide proof they are receiving Social Security Disability Benefits or Railroad Retirement because of disability. Discount applies to fishing license only. Disabled nonresidents need to buy a regular nonresident license.
- Resident annual disabled veteran's fishing license —Fee \$3.00. Veterans must provide proof they are receiving benefits from the Veteran's Administration for a service or non-service related disability of more than 70%. Nonresident disabled veterans must purchase a regular nonresident license.
- Free annual resident armed forces fishing license for members of the U.S. armed forces who exhibit proof that they are in active service with the armed forces and that they are a resident on furlough or leave.
- Nonresident individual (annual) fishing license—Fee \$40.00.
- Nonresident 4-day individual license—Fee \$18.00.
- Nonresident 15-day individual license—Fee \$24.00.
- Nonresident 15-day family license—Fee \$40.00. Includes children 16 & 17 years old.
- Nonresident annual family license—Fee \$65.00. Includes children 16 & 17 years old.
- Annual Inland Trout Stamp Privilege (residents and nonresidents)—\$7.25. See Wisconsin 2004-2005 Trout Fishing Regulations and Guide for license restrictions. Required in addition to the fishing license to fish trout on tributaries to Lake Superior and all inland waters, except Green Bay and Lake Michigan tributaries up to the first dam or lake.
- Annual Great Lakes Trout and Salmon Stamp Privilege (residents and nonresidents)— \$10.00. Required in addition to the fishing license to fish trout or salmon on Lake Superior, Lake Michigan, Green Bay and the tributaries of Lake Michigan and Green Bay up to the first dam or lake - see definition on page 55.
- Two-day Sports fishing license for residents and nonresidents—Fee \$14.00. This license entitles a resident or nonresident to fish the outlying waters of Lake Superior, Lake Michigan, and Green Bay, as well as Lake Michigan and Green Bay tributaries upstream to the first dam or lake. No Great Lakes trout and salmon stamp privilege is required because the privilege is included in the license.

# Automated License Issuance System

The automated license issuance system (ALIS) for license and stamp sales has eliminated the need to affix a stamp to your license when fishing for trout in inland waters or salmon and trout on the Great Lakes. The stamp privilege you have purchased will be printed on the license. If you pay for a stamp and still want to receive the actual stamp, you can get one at a DNR service center at no additional cost or through the mail for an additional fee.

#### Lost Fishing Licenses/Stamps

If you lose your fishing license, you may obtain a duplicate for \$7.00 at DNR Service Centers, some county clerk offices, or other ALIS vendors. **Duplicate stamps are not available.** Lost stamps will need to be replaced by purchasing a new stamp privilege at full price.

# Inland Trout/Great Lakes Trout and Salmon Stamp Privileges

You must have an inland trout stamp privilege if you need a fishing license and intend to fish for trout in inland waters, including streams flowing into Lake Superior. You need a Great Lakes Trout and Salmon Stamp Privilege to fish for trout and salmon in Lake Superior, Lake Michigan, and streams that flow into Green Bay and Lake Michigan from their mouths up to the first dam or lake including the Milwaukee River upstream to the Grafton Dam in the village of Grafton and tributaries of the Milwaukee River upstream to the first dam or lake, and the Menomonee River upstream to the Lepper Dam in the village of Menomonee Falls and tributaries of the Menomonee River upstream to the first dam or lake. Anyone who is exempt from the requirements to have a fishing license or who is not

required to pay a fee for a fishing license also does not need to purchase an Inland Trout or Great Lakes Trout and Salmon Stamp Privilege to fish for trout in those waters. Anyone who must purchase a fishing license, must also purchase trout stamp prvileges to fish trout waters. Please consult the **2004-2005 Trout Fishing Regulations and Guide** for further trout and salmon information. For online information on Lake Michigan and its tributaries visit http://www.dnr.state.wi.us/org/water/fhp/fish/lakemich

# Fishing Guide Licenses

Only licensed fishing guides may guide anglers for monetary compensation. Guide licenses may be purchased for a fee of \$40 for a resident and \$100 for a nonresident. Interested persons may call 608/266-2621 for application materials.

# Lake Sturgeon Tags

If you fish for lake sturgeon with hook and line, you must first obtain a free tag from your local DNR Service Center or ALIS licensing outlet. You are allowed one tag for Lake Superior, Wisconsin-Minnesota boundary waters, or inland waters, and a second, separate tag for fishing Wisconsin-Michigan boundary waters. After you catch a lake sturgeon of legal length that you wish to keep, immediately validate and attach your tag to the fish just in front of the sturgeon's tail, then register your catch at a DNR registration station no later than 6 p.m. the day after you caught the fish.

# **Statewide Fishing Restrictions**

# It is illegal—

# Licenses

- to fish in any waters of this state without a Wisconsin fishing license and stamp privilege as required. **You must have your fishing license with you when fishing** and present it to a warden on request. Even waters with no public access (including most private ponds) are considered waters of the state and the appropriate license, tag, or stamp is still required.
- to possess, loan, or borrow another person's license, or tag.

# Angling Methods and Lures

- to fish with more than three hooks, baits, or lures.
- to take fish by any means other than angling unless otherwise provided.
- to leave any fish line unattended except when using licensed setlines or bank poles. During the open water season, anglers must remain within 100 yards of their line.
- to fish using the technique known as "jug" fishing in all waters of the state.
- to possess or use spears, snag hooks, gill nets, trammel nets, hoop nets or fish traps or to use or possess on the water unlicensed setlines, bank poles and trotlines. See the 2004-2005 Wisconsin Spearing and Netting Regulations for more information.
- to fish by snagging, foul-hooking, or attempting to hook fish other than in the mouth.
- to keep foul-hooked, snagged or any fish not hooked in the mouth.
- to take fish other than rough fish by hand.
- to take fish using a firearm or pellet gun.
- to fish with a hook and line while possessing a dip net (a landing net is not a dip net).
- to motor troll except in counties and waters listed in the section titled Special Regulations Listed by County (see definition of motor trolling on page 14).
- to tag fish without obtaining a scientific collectors permit.

# Bait

- to release unused bait fish into Wisconsin's lakes, ponds, rivers, and streams.
- to possess live crayfish while fishing or while possessing angling equipment on any inland water, except the Mississippi River.

- to use goldfish or alewife in any form for bait in state waters except that alewife may be used on Lake Michigan, Green Bay and their tributary streams up to the first dam or lake.
- to remove insect larvae from a trout stream except that a licensed angler may take insect larvae or nymphs from trout streams by hand (no seines or nets) during the open trout season for their immediate personal use as bait in the stream from which they were taken. All larvae and nymphs must be returned to the stream prior to leaving the stream from which taken.
- to use gamefish as bait unless they meet any length restriction for the water body you are fishing and are included in your daily bag limit for that species.
- to possess live bait on waters where only the use of artificial lures is authorized.

# Seasons, Bag Limits, and Length Limits

- to fish for a species of fish during the closed season for that species (includes catch and release fishing).
- To possess a fish that is above a maximum length limit or below the minimum length limit established for the waters being fished
- to take, catch, kill, or fish for any variety of fish in excess of the daily bag limit.
- to group bag. For example, if an angler catches a limit of 25 panfish and gives them to another person, the person catching the fish has attained their daily bag limit and can no longer keep panfish that day. Any fish received are considered part of the recipient's possession limit, but not part of their daily bag limit (unless they are on the water)
- to possess or fish for more than the daily bag limit of fish while you're fishing or while you're on the water, shore of the water, or on the ice.
- to possess more than twice the daily bag limit at any time, except on the Wisconsin-Michigan boundary waters where only one daily bag limit can be possessed. The possession limit for the Great Lakes and its tributaries having anadromous trout is twice the daily bag limit.
- to transport fish subject to a length limit, unless you leave the skin and scales intact (on the fish); the heads and tails can't be removed unless the dressed fish or fillets meet the minimum length limit.
- to sort fish. Any fish you take into possession which you do not release immediately is part of your daily bag limit even if it is released later.
- to fish in trout streams when the trout season is closed except that rough fish may be taken by hand.

# **Restricted Fishing Areas**

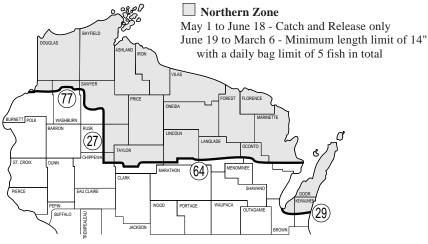
- to sponsor a fishing tournament without a permit from the DNR.
- to fish in fish refuges. Refuges are posted "No Fishing" with DNR or U.S. Fish and Wildlife Service signs. See additional information on page 16.
- to fish using any method other than hook and line within 200 feet of a fishway, lock, or dam.
- to fish within 500 feet of any DNR net or weir when the area is posted by DNR.

# Other

- to deposit fish entrails into Wisconsin waters.
- to use or possess a box or container in which to hold live fish unless a legible tag bearing the owner or user's name and address is attached to the container. Containers and live boxes used by anglers while fishing are exempt from this requirement.
- to buy, sell, or trade any game fish. It is legal to sell rough fish (definition; page 12).
- to transport live rough fish (except goldfish, dace, and suckers) into or within the state without a permit from the DNR.
- to withold catch and fishing effort information when interviewed by authorized DNR creel clerks.

### Largemouth and Smallmouth Bass Management Zones

The following map identifies the boundary and regulation differences between the Northern and Southern Bass Management Zones. Check the **Special Regulations - Listed by County** for exceptions to the following statewide regulations. See tables on pages 55-59 for specific application of Northern and Southern Bass Management Zone rules for Lake Michigan, Green Bay, and their tributaries.



#### Southern Zone

May 1 to March 6 - Minimum length limit of 14" with a daily bag limit of 5 fish in total.

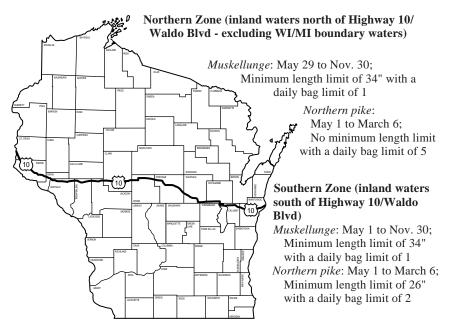
# **Ceded Territory**

The ceded territory encompasses 22,400 square miles of northern Wisconsin that was ceded to the United States by the Lake Superior Chippewa Tribes in 1837 and 1842. Some special fisheries regulations occur in the ceded territory as a result of Chippewa off-reservation treaty rights as mandated by Federal Court rulings. Some waters may have more restrictive bag or length limits. Check for public notices at access points.



# Muskellunge and Northern Pike Management Zones

US Highway 10 divides the state into a northern and southern management zone for muskellunge and northern pike. Check the **Special Regulations - Listed by County** for exceptions to the following statewide regulations:



# **General Information**

# Anglers' Club

The "Hooked on Wisconsin" Anglers' Club is a program that acknowledges resident and nonresident anglers for their outstanding sport fishing catches. Anglers may apply for membership in the Live Release, Kept Fish, or Mixed Bag categories. Write: Anglers' Club, FH/3, P.O. Box 7921, Madison, WI 53707-7921 for complete details.

# **Artificial Lures**

Some regulations restrict anglers to the use of artificial lures only. Just what is an artificial lure? An artificial lure means a spoon, spinner, plug, or other fish bait made of hair, feathers, cork, wood, rubber, metal, plastic, or other synthetic materials, or combinations of these materials. An artificial lure may not include natural or organic food stuffs like corn, marshmallows, dough, cheese, meat, living or dead organisms or parts thereof, except hair, feathers, cork, wood, and rubber.

# **Boating Information**

A wearable personal flotation device (life jacket) of the correct size for the intended wearer must be available for each person in a boat. Additional boating information is contained in Wisconsin Boating Regulations available from any WDNR office, or by calling (608) 266-2141. Information on boat registration can be obtained by calling (608) 266-2107.

# Camping

Camping on state-owned lands is strictly prohibited except within designated camping areas. Check with the local DNR office for specific camping regulations

# Catch and Release: It will grow on you!

Fish you wish to release, and fish not meeting the legal length limit, should be handled carefully with wet hands and played as little as possible. When fish are deeply-hooked, cut the line as closely to the hook as possible and let the fish go. ATTENTION MUSKY ANGLERS! It is recommended that you use a quick set rig when fishing for muskies with live bait.

# Clamming

People who wish to gather more than 50 pounds of clams a day or buy or sell any clams taken from Wisconsin waters must be licensed and must comply with commercial clamming regulations. The National Park Service strictly prohibits the collection of live clams (or shell) from the St. Croix and Namekagon rivers. For additional clamming regulation information, call or write DNR's Bureau of Fisheries Management and Habitat Protection, FH/3, P.O. Box 7921, Madison, WI 53707, (608) 267-7498.

# Crayfish

- A fishing or small game license is required to take crayfish.
- No person may possess live crayfish and angling equipment simultaneously on any inland water except the Mississippi River.
- No person may place, deposit, throw or otherwise introduce live crayfish or crabs into any water of the state unless a permit authorizing introduction has been issued.
- Crayfish traps placed in trout streams shall conform to the dimensions of minnow traps. See **Minnow Regulations** on page 13.

There are no bag or size limits on crayfish and no closed season except on the **Wisconsin**/ **Minnesota boundary waters** where the open season is from May 1 to the following March 1, both dates inclusive.

Crayfish scoops may be used in the **Wisconsin/Minnesota boundary waters** provided the scoops do not exceed 4 feet in length, 3 feet in width and 18 inches in depth attached to a handle not to exceed 4 feet in length.

Crayfish may be taken in all waters by the following means only: By hand, by use of minnow seines and minnow dip nets, where the same are permitted for the taking of minnows, and by crayfish traps (other than in trout streams) with the entrance to the trap not to exceed 2-1/2 inches at the greatest diagonal measurement. Traps must bear the name and address of the owner and must be raised and emptied at least once each day following the day set.

Only parts of fish or fish by-products including fish meal or prepared parts of such fish may be used for bait.

Floats or markers used to locate traps may not exceed 5 inches in size and may not extend more than 4 inches above the water surface and be of a color other than orange or fluorescent coloration.

# Endangered and Threatened (E/T) Species

Without a permit, it is illegal to take, transport, or sell any species that is included on the Wisconsin Endangered and Threatened Species List . Endangered fish species include skipjack herring, crystal darter, gravel chub, bluntnose darter, starhead topminnow,

goldeye, striped shiner, black redhorse, pallid shiner, and slender madtom, Threatened fish species include blue sucker, black buffalo, longear sunfish, redfin shiner, river redhorse, greater redhorse, pugnose shiner, Ozark minnow, gilt darter, and paddlefish. Visit http://www.dnr.state.wi.us/org/land/er/ to find additional listed species information.

# **Frogs and Turtles**

A fishing or small game license is required to take frogs and turtles. Some species are protected and may not be harvested.

These regulations apply to native Wisconsin frog and turtle species, regardless of their origin.

No non-resident harvest or possession is allowed, except for unprotected aquatic turtles.

#### **License Requirements**

All residents and non-residents who collect, attempt to collect, or possess native Wisconsin aquatic turtles must possess one of the following resident or non-resident licenses: Fishing, Small Game, Sports, Conservation Patron, Setline\*, or Set or Bank Pole\*. Existing Senior Citizen Recreational Cards also qualify. In addition to the licenses listed above, residents holding a Commercial Fishing License may harvest turtles on Mississippi River Boundary Waters. (\* These licenses are available only to residents).

#### Seasons

**Frogs.** The open frog season runs from the Saturday nearest May 1 through December 31. There is no open season for bullfrogs, Rana catesbeiana, in Jefferson County.

**Turtles.** The open turtle season runs from July 15 through November 30. Turtles or turtle eggs may not be taken during the closed season.

#### **Possession Limits**

Persons may collect or possess up to 5 individuals of each species with the following exceptions:

- The possession limit for snapping turtles and softshell turtles is 3 statewide. The one exception is the Mississippi River, where the possession limit is 10 for snapping turtles and 5 for softshell turtles.
- Licensed bait dealers and registered fish farmers may possess more than 5 specimens of any unprotected amphibian species which are collected or possessed as part of a bait collection or shipment.

It is illegal to sell native amphibians and reptiles, except:

- Eastern tiger salamanders, mudpuppies, and northern leopard frogs collected in state may be sold in state to education and research institutions\*.
- Native amphibians and reptiles collected outside the state may be sold out of state\*
- Legally harvested dead turtles and their parts may be sold during the open season

\*Note: A Class A Captive Wild Animal Farm License is required to sell under the above exceptions

#### Size Limits

- Snapping turtle size limits are a 12-inch minimum and a 16-inch maximum carapace (top shell) length.
- There are no size limits for other turtles.

#### Harvesting Methods

• It is unlawful to take frogs by firearms or airguns.

- Turtles may be taken by hand, dip net, hook and line, set line, set or bank poles, hooking, or hoop net trap (see allowed design). No other trap types are allowed.
- Turtles may not be taken by hook and line from trout streams during the closed trout season.
- The number of hoop traps that can be operated are 10 in Iowa-Wisconsin or Minnesota-Wisconsin boundary waters and 3 in all other waters of the state.

#### **Hoop Net Trap Specifications**

Traps must be made of stretchable fabric (e.g., nylon) and must have a minimum mesh stretch of 6 inches.



No wire mesh is allowed. Each trap must have a metal tag showing the name and address of the operator attached, and must be visible above the water's surface. The operator identified on the trap tag is the only person authorized to tend these traps. Traps must be set with the hoops exposed a minimum of 2 inches above the water's surface. Turtle traps must be checked and the entrapped contents removed at least once each day after the day they are set in all waters.

# Game Fish, Rough Fish, and Minnows; Definitions

By Wisconsin law, game fish are defined as all varieties of fish except rough fish and minnows. Rough fish include dace, suckers, carp, goldfish, redhorse, freshwater drum, burbot, bowfin, gar, buffalo, lamprey, alewife, gizzard shad, smelt, mooneye, and carpsuckers. Minnows include suckers, mud minnow, madtoms, stonecat, killifish, stick-leback, trout perch, darters, sculpins, and all species in the minnow family (except goldfish and carp).

# Health Advisory for Eating Fish

Although fish are delicious and nutritious, some fish contain contaminants at levels that can pose health risks to people who eat fish frequently. To reduce people's exposure to these contaminants, the state issues advice to help you plan what fish to keep as well as how often and how much fish to eat. Please read the information below and consult the complete fish consumption advisory as a guide to eating fish low in contaminants. Fish consumption advice is provided for fish that contain mercury and for fish that contain polychlorinated biphenyls (PCBs) and other compounds.

**Statewide mercury advisory:** Mercury is found in almost all waters throughout the state. Wisconsin's new statewide advice for most of Wisconsin's inland (non-Great Lakes) waters recommends that:

# Women of childbearing years, nursing mothers and all children under 15 may eat:

• One meal per week of bluegill, sunfish, black crappie, white crappie, yellow perch or bullheads **AND** 

• One meal per month of walleye, northern pike, smallmouth bass, largemouth bass, channel catfish, flathead catfish, white sucker, drum, burbot, sauger, sturgeon, carp, white bass and rock bass or other species\*

\*The exception is muskies, which should not be eaten by this group of people because of the high mercury content in muskies.

#### Men, and women beyond their childbearing years may eat:

- Unlimited amounts of bluegill, sunfish, black crappie, white crappie, yellow perch or bullheads **AND**
- One meal per week of northern pike, smallmouth bass, largemouth bass, channel catfish, flathead catfish, or other species.

On certain waters, where data indicates higher mercury levels, more restrictive advice is needed. In addition, fish purchased from stores or restaurants may contain mercury. Consult the fish consumption advisory booklet for more specific advice.

**PCB advisory:** PCBs are most often associated with industrialized river systems and the Great Lakes. Check the complete fish consumption advisory for specific recommendations on how many meals you can safely eat of fish species caught from waters contaminated with polychlorinated biphenyls (PCBs), such as Lakes Michigan and Superior, some large rivers and other surface waters. PCBs are generally stored in the fat of fish, so you can reduce PCB levels in fish you eat by trimming away the fatty areas and properly cooking your fish. The complete advisory contains more information on cooking and cleaning your fish.

**Complete fish consumption advisory:** You can download the complete fish consumption advisories directly from the website at: http://www.fishingwisconsin.org. For a printed copy, call or write your local DNR office or local health department for a free advisory. You can also call the Bureau of Fisheries Management and Habitat Protection at (608) 267-7498.

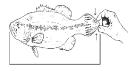
# Ice Fishing

Fishing holes cut through the ice cannot measure more than 12 inches across. The doors of enclosed fishing shelters must be readily opened from the outside while occupied; they may be locked only while not in use. The shelter owner's name and address (in English) must be legibly painted or otherwise affixed on the outside of the fishing shelter with block lettering a minimum of one inch square and in contrasting colors. Fishing shelters that are occupied or otherwise in use are exempt from this requirement. Fishing shelters on Wisconsin boundary waters with Iowa, Michigan or Minnesota must display the name and address on all shelters at all times, even portable shelters that are occupied or in use. After the date for removing shelters from the ice, you may continue to use a portable shelter, but you must remove it when it is not occupied. Shelters must be removed daily on the Fox River in Brown County from the DePere Dam downstream. All ice fishing shelters must be completely removed from:

- Lake Michigan, Green Bay, Lake Superior, and inland waters north of Highway 64 by March 15.
- Inland waters south of Highway 64 by March 5.
- Wisconsin-Michigan boundary waters by March 15.
- Wisconsin-Minnesota boundary waters by March 1.
- Wisconsin-Iowa boundary waters by February 20.

# **Measuring Fish**

Fish must be measured in a straight line from the tip of the snout with the mouth closed to the end of the compressed tail.



# **Minnow Regulations**

It is illegal for anyone to possess more than 600 minnows except licensed bait dealers and residents younger than 16 years. It is also illegal for nonresidents to sell minnows, crayfish, or frogs as bait. Residents more than 16 years old must have a bait dealer's license to sell

minnows, crayfish, or frogs for bait. Residents under 16 years can possess no more than 5,000 of each species and can sell less than \$500 worth annually without a bait dealer's license. NO minnow species may be netted or trapped in Lake Superior and its tributaries. No minnow species may be trapped or netted in Lake Michigan or Green Bay, except suckers may be taken with dip nets only. No minnow species, except suckers, may be trapped or netted from the tributaries to Lake Michigan and Green Bay. Only licensed bait dealers with a permit from the DNR, may use minnow seines or minnow dip nets of any type or description in inland trout streams or tributary spring ponds. During the open trout season, people who do not possess a bait dealer's license can't use more than three minnow traps to remove minnows from trout streams.

Bait minnows may be taken, where allowed, by the following methods only:

- Hook and line.
- With seines no more than 35 feet long with a mesh no larger than one-half inch stretch measure in inland waters. Fifty-foot lengths of seine may be used in Minnesota and Iowa boundary waters.
- With dip nets no more than eight feet in diameter or square.
- With traps no more than 24 inches long and 16 inches in diameter or square with a throat measuring one-and-a-half inches or less. All traps must bear their owner's name and address and be emptied at least once every 48 hours (once every 24 hours on trout streams). On Minnesota and Iowa boundary waters, minnows must be removed from traps at least once a day from one hour before sunrise to one hour after sunset.

# **Motor Trolling**

"Motor trolling" is trailing a lure, bait, or similar device used to attract or catch fish from a boat while being propelled (forwards or backwards) by a motor or a sail or while being towed by a boat being propelled by a motor or sail. Motor trolling is illegal except in some counties and waters as listed in the section titled **Special Regulations - Listed by County**, beginning on p. 17. Casting and immediate retrieval of a bait or lure while positioning a boat is not trolling. "Backtrolling" is only legal in waters where motor trolling is allowed. "Position fishing" is fishing from a boat where the fishing line extends vertically into the water while the boat is maneuvered (forwards or backwards) by a motor used to position the boat over underwater structure. Position fishing is allowed statewide in all waters.

# **Native American Reservations**

Native American reservations in Wisconsin are governed by a unique blend of federal, state, and tribal law. You should find out about current tribal policies for natural resources use at each tribal headquarters before entering a reservation to hunt or fish. Failure to do so may place you in conflict with the law and subject you to enforcement action.

# Panfish

The term "panfish" is defined as any of the following species: bluegill, pumpkinseed, black and white crappie, yellow perch, green sunfish, warmouth, and orangespotted sunfish.

# **Public Access**

Many public fishing piers and boarding docks are now wheelchair-accessible. To receive information regarding barrier-free public access sites on Wisconsin waters, contact your nearest DNR service center. Each service center has a copy of *Fishing and Boating, Access for Everyone*. Copies of individual location maps with descriptions of the amenities available at that site can be provided to you. This information may be especially useful for anglers with disabilities and others looking for good shorefishing opportunities.

# **Record Fish**

If you think you or someone else has caught a fish that may be a state record, here's what to do:

- don't clean or freeze the fish.
- keep the fish cool—preferably on ice.
- get the fish weighed as soon as possible on a certified scale (found in grocery, hardware stores, etc.) and witnessed by an observer.
- contact the nearest DNR office to get the fish species positively identified and to find out whether the fish is a state record.

For a complete list of Wisconsin's record fish, contact any DNR Service Center or write to or call: WDNR, Bureau of Fisheries Management and Habitat Protection, FH/3, P.O. Box 7921, Madison, WI 53707, (608) 267-9426.

Wisconsin's Hook and Line Record Fish (For a complete list contact any DNR office)				
Species	Weight	Date caught	Location caught	
Bass, Largemouth	11 lbs. 3 oz.	10/12/40	Lake Ripley, Jefferson Co.	
Bass, Smallmouth	9 lbs. 1 oz.	6/21/50	Indian Lake, Oneida Co.	
Bass, Rock	2 lbs. 15 oz.	6/2/90	Shadow Lake, Waupaca Co.	
Bass, Hybrid Striped	13 lbs. 14.2 oz.	03/16/02	Lake Columbia, Columbia Co.	
Bass (White)	4 lbs. 6 oz.	9/24/77	Okauchee Lake, Waukesha Co.	
Bluegill	2 lbs. 9.8 oz.	8/2/95	Green Bay, Brown Co.	
Bigmouth Buffalo	54 lbs. 0oz.	06/10/88	Burlingame Lake, Burnett Co.	
Bullhead, Black	5 lbs. 8 oz.	9/2/89	Big Falls Flowage, Rusk Co.	
Bullhead, Brown	3 lbs. 12 oz.	7/31/72	Nelson Lake, Sawyer Co.	
Bullhead, Yellow	3 lbs. 5 oz.	6/6/83	Nelson Lake, Sawyer Co.	
Carp, Common	57 lbs. 2 oz.	8/28/66	Lake Wisconsin, Columbia Co.	
Catfish, Channel	44 lbs. 0 oz.	1962	Wisconsin River, Columbia Co.	
Catfish, Flathead	74 lbs. 5 oz.	3/30/01	Mississippi River, Vernon Co.	
Crappie, Black	4 lbs. 8 oz.	8/12/67	Gile Flowage, Iron Co.	
Crappie, White	3 lbs. 13.1 oz.	5/04/03	Cranberry Marsh, Monroe Co.	
Drum (Sheepshead)	35 lbs. 4 oz.	8/29/92	Mississippi River, Crawford Co.	
Muskellunge	69 lbs. 11 oz.	10/20/49	Chippewa Flowage, Sawyer Co.	
Muskellunge, Tiger	51 lbs. 3 oz.	7/16/19	Lake Vieux Desert, Vilas Co.	
Northern Pike	38 lbs. 0 oz.	8/6/52	Lake Puckaway, Green Lake Co.	
Perch, Yellow	3 lbs. 4 oz.	1954	Lake Winnebago, Winnebago Co.	
Pumpkinseed	1 lb. 2 oz.	5/27/03	Big Round Lake, Polk Co.	
Salmon, Coho	26 lbs. 1.9 oz.	8/21/99	Lake Michigan, Milwaukee Co.	
Salmon, Chinook	44 lbs. 15 oz.	7/19/94	Lake Michigan, Door Co.	
Sauger	5 lbs. 13 oz.	11/08/88	Lake Wisconsin, Columbia Co.	
Sturgeon, Lake	170 lbs. 10 oz.	9/22/79	Yellow Lake, Burnett Co	
Sturgeon, Shovelnose	7 lbs. 5 oz.	9/7/98	Mississippi River, Vernon Co	
Trout, Brook (inland)	9 lbs. 15 oz.	9/02/44	Prairie River, Lincoln Co.	
Trout, Brook (outlying)	10 lbs. 1 oz.	6/8/99	Lake Michigan, Ozaukee Co.	
Trout, Brown (inland)	18 lbs. 6 oz.	5/07/84	Lake Geneva, Walworth Co.	
Trout, Brown (outlying)	35 lbs. 1.9 oz.	9/08/96	Lake Michigan, Kewaunee Co.	
Trout, Lake (inland)	35 lbs. 4 oz.	6/01/57	Green Lake, Green Lake Co.	
Trout, Lake (outlying)	47 lbs. 0 oz.	9/09/46	Lake Superior, Bayfield Co.	
Trout, Rainbow (inland)	4 lbs. 4oz.	7/02/03	WF Kickapoo River, Vernon Co.	
Trout, Rainbow (outlying)	27 lbs. 2 oz.	7/26/97	Lake Michigan, Kewaunee Co.	
Walleye	18 lbs. 0 oz.	9/16/33	High Lake, Vilas Co.	

# Refuges, Fish

Occasionally, fish need additional protection during critical times of their lives. Fish refuges are one of the tools a fisheries biologists uses to provide this protection. Refuges are generally created to protect spawning fish or the nursery areas of developing fish. All refuges are posted with No Fishing signs from the DNR or the US Fish and Wildlife Service. It is illegal to take, disturb, catch, capture, kill, or fish for fish in any manner in a posted refuge. Some refuges are operated year round, while others restrict angler access seasonally. Anglers should contact their local fisheries biologist for more detailed information on refuges in their immediate area.

# Residency, Establishing

You are eligible to obtain a resident license if:

- immediately before applying for a license, you have maintained your permanent residence and have lived in Wisconsin for a period of 30 days. Ownership of property and payment of property tax do not alone establish residency.
- you are on active military duty stationed in Wisconsin;
- you are a full-time undergraduate student in residence at a Wisconsin college or university offering a Bachelor's Degree; or,
- you are an alien residing in the state while attending a Wisconsin high school or agricultural short course at the University of Wisconsin.

# **Rough Fish**

Suckers, redhorse, carp, and other rough fish may be taken by hand or hook and line. However, it is illegal to fish by hook and line in a trout stream during the closed trout season. (See separate *2004-2005 Spearing and Netting Regulations*). You may return rough fish taken by hand or hook and line to the water. Rough fish taken by spear or bow and arrow may not be returned to the water. Please do not leave them on shore.

# **Tagged Fish**

DNR fisheries biologists attach tags to fish for research purposes. If you catch a tagged fish, please notify the nearest DNR office with the tag number, when and where the fish was caught, its length, and its weight. If you keep the fish, send in the tag; if you release it, leave the tag on the fish but be sure to record the tag number. It is illegal for an angler to tag a fish without first obtaining a scientific collectors permit.

# **Urban Fishing**

Urban fishing waters are small lakes and ponds under 25 acres that are intensively and cooperatively managed with a municipality. They are posted with signs, have special regulations, and their shoreline is accessible to the public. Special regulations on designated urban waters in the Southeast Region are: a year-round season, no length limits, and a special season (March 13 thru April 23, 2004) for juveniles 15 years of age and younger and certain disabled anglers only. They also have a daily bag limit of three (3) trout, one (1) gamefish (largemouth bass, smallmouth bass, walleye, sauger, and northern pike), and ten (10) panfish (bluegill, crappie, pumpkinseed, yellow perch, and bullhead). The following urban waters in the counties in the SE Region are posted with the special regulations that apply: Kenosha County: Anderson Park, Bong Children's Pond, Poerio Park; Milwaukee County: Brown Deer Park, Dineen Park, Estabrook Park, Franklin High School, Greenfield Park, Holler Park, Humboldt Park, Jackson Park, Juneau Park, Kosciuszko Park, McCarty Park, McGovern Park, Miller Park, Mitchell Park, Oak Creek Parkway, Saveland Park, Shoetz Park, Scout Lake, Sheridan Park, Washington Park, Wilson Park; Ozaukee County: Harrington Beach Quarry, Mequon Rotary Park East and West, Pucketts Pond, Schowalter Park, Willow Brooke Park; Racine County: Gorney Park, Johnson Park, Lockwood Park, Pritchard Park, Quarry Lake, Reservoir Park; Sheboygan

**County:** Sheboygan Quarry, Memorial Park, River Park Lagoon; **Walworth County**: Ceylon Lagoon, Congdon Park, Millpond Park Pond **Washington County**: Boot Lake, Hartford Millpond, Homestead Hollow Park, Kewaskum Millpond, Sandy Knoll Park, Wells Lake; **Waukesha County**: Calhoun Park, Heyer Park North and South, Lepper Dam Millpond, Lions Park-Overland, Menomonee Park, Minooka Park, Muskego Park, Nixon Park, Regal Park, and Woodfield North and South

Current fish stocking and regulation information is available from February 15th through November 15th on the 24-hour Urban Waters Fishing Hotline at 414/263-8494 in the Milwaukee Metro Area or toll free at 1-888-FISH-LNE (1-888-347-4563).

# Warden Authority

Conservation wardens performing their duties may enter private land at any time. Wardens may also seize as evidence all fish taken or possessed in violation of the law, and any equipment used in connection with a violation.

# **Special Regulations - Listed by County**

Remember: These regulations apply in addition to the statewide general regulations! Trout regulations are covered in a separate booklet. *New regulation changes for 2004-2005 are italicized.* A identifies a quality fishing opportunity.

### Great Lakes, Tributaries, and Boundary Waters—see pp. 48-61.

#### ADAMS

- Mason Lake: Motor trolling is permitted.
- ☆ Wisconsin River (including Castle Rock and Petenwell Flowages): ➡. Motor trolling is permitted. The minimum length limit on northern pike is 32" with a daily bag limit of 1. The minimum length limit on walleye and sauger is 15", but fish from 20" through 28" may not be kept and only one fish over 28" is allowed.

#### ASHLAND

Ashland County is in the ceded territory (see page 8 for additional ceded territory information). Tributaries to Lake Superior have different regulations for walleye, sauger, and northern pike (see p. 60).

- Clam Lake (Upper): There is no minimum length limit on walleye, but only one fish over 14" is allowed.
- Day Lake: After June 18, the minimum length limit on largemouth and smallmouth bass is 18" and the daily bag limit is 1. The minimum length limit on muskellunge is 28".
- ☆ East Twin Lake: After June 18, the minimum length limit on largemouth and smallmouth bass is 18" and the daily bag limit is 1. The minimum length limit on muskellunge is 28".
- English Lake: There is no minimum length limit on walleye, but walleye from 14" through 18" may not be kept, and only one fish over 18" is allowed.
- Flambeau River (North Fork and tributaries up to the first dam or lake): There is no minimum length limit on walleye, but only one fish over 14" is allowed.
- Gordon Lake: There is no minimum length limit on walleye, but only one fish over 14" is allowed.
- ☆ Kakagon River and Slough: Motor trolling is permitted. After June 18, the minimum length limit on largemouth and smallmouth bass is 22" and the daily bag limit is 1. The daily bag limit on walleye and sauger is 5, the minimum length limit is 15", but only 1 may be over 20".

- ☆ Lake Galilee: There is no minimum length limit on walleye, but only one fish over 14" is allowed. The minimum length limit on muskellunge is 40". The bag limit on panfish is 10 in total.
- Lake Superior: See the Lake Superior regulations on p. 60.
- \* Lake Three: After June 18, the minimum length limit on largemouth and smallmouth bass is 18" and the daily bag limit is 1.
- Little Clam Lake: After June 18, the minimum length limit on largemouth and smallmouth bass is 18" and the daily bag limit is 1.
- Mineral Lake: The minimum length limit on walleye is 18" with a daily bag limit of 3. After June 18, the minimum length limit on largemouth and smallmouth bass is 18" and the daily bag limit is 1.
- Potter Lake: The minimum length for muskellunge is 28".
- Spider/Moquah Chain: The minimum length limit on walleye is 18" with a daily bag limit of 3. The minimum length on muskellunge is 28".
- ☆ Spillerburg Lake: There is no minimum length limit on walleye. After June 18, the minimum length limit on largemouth and smallmouth bass is 18" and the daily bag limit is 1. The minimum length limit on muskellunge is 28".
- Zielke Lake: There is no minimum length limit on walleye, but only one fish over 14" is allowed.

#### BARRON

Barron County is in the ceded territory (see page 8 for additional ceded territory information). Motor trolling is permitted county-wide. The county-wide minimum length limit on muskellunge is 40".

- Chetek Chain of Lakes (Prairie, Chetek, Pokegama, Mud, and Ten Mile Lakes): The minimum length limit on northern pike is 26" and the daily bag limit is 2.
- Chetek River (below the Chetek Dam). There is no minimum length limit on northern pike and the daily bag limit is 5.
- Loon Lake: There is no minimum length limit on walleye.
- **Staples Lake:** The minimum length limit on northern pike is 26" and the daily bag limit is 2.

#### BAYFIELD

Bayfield County is in the ceded territory (see page 8 for additional ceded territory information). Motor trolling is permitted county-wide. Tributaries to Lake Superior have special regulations for walleye, sauger, and northern pike. See the Lake Superior regulations on p. 60.

- Bladder Lake: The daily bag limit on panfish is 10 in total.
- ☆ Bony Lake: There is no minimum length limit on walleye, but only one fish over 14" is allowed. The minimum length limit on muskellunge is 40".
- ☆ Cable Lake: After June 18, the minimum length limit on largemouth and smallmouth bass is 18" and the daily bag limit is 1.
- Crooked Lake: After June 18, the minimum length limit on largemouth and smallmouth bass is 18" and the daily bag limit is 1.
- ☆ Diamond Lake: The minimum length limit on northern pike is 32" and the daily bag limit is 1. There is a 15-inch minimum length limit on walleye, but walleye from 20" to 28" may not be kept and only one fish over 28" is allowed. The daily bag limit on walleye is 3.
- ☆ Eau Claire Lake, Middle: There is no minimum length limit on walleye, but only one fish over 14" is allowed. The minimum length limit on muskellunge is 40".
- ☆ Eau Claire Lake, Upper: The minimum length limit on muskellunge is 40".

- Ellison Lake: The minimum length limit on northern pike is 26" and the daily bag limit is 2.
- Jackson Lake: There is no minimum length limit on walleye, but only one fish over 14" is allowed.
- ☆ Lund Lake: After June 18, the minimum length limit on largemouth and smallmouth bass is 18" and the daily bag limit is 1.
- **Muskellunge Lake:** The minimum length limit on northern pike is 26" and the daily bag limit is 2.
- ☆ Namekagon Lake: There is no minimum length limit on walleye, but only one fish over 14" is allowed. The minimum length limit on muskellunge is 50".
- Namekagon River and Flowages: Lake sturgeon season is closed all year.
- ☆ Pike Lake Chain (includes Buskey Bay, Millicent, Hart, Twin Bear, Eagle, Flynn, and McCarry): There is no minimum length limit on walleye, but only one fish over 14" is allowed. The minimum length limit on muskellunge is 40".
- Sand Bar Lake: The minimum length limit on northern pike is 26" and the daily bag limit is 2.
- Sawdust Lake: The daily bag limit on panfish is 10 in total.
- **Tomahawk Lake:** The minimum length limit on northern pike is 26" and the daily bag limit is 2.
- Totagatic River and Flowages: Lake sturgeon season is closed all year.
- Lake Superior: See the Lake Superior regulations on p. 60.
- ☆ Wiley Lake: After June 18, the minimum length limit on largemouth and smallmouth bass is 18" and the daily bag limit is 1.

# BROWN

The daily bag limit on catfish is 25, county-wide.

- Fox River: ←. Motor trolling is permitted. Upstream to the De Pere Dam is considered part of Lake Michigan. See the Lake Michigan regulations on p. 58. From the dam at De Pere upstream is inland water. There is no minimum length limit on walleye from the De Pere Dam upstream to the Neenah-Menasha Dam.
- Green Bay: See the Lake Michigan regulations on p. 58.
- Tributary Streams to Green Bay: See the tributary streams regulations on p. 55.

# BUFFALO

- Chippewa River upstream from the Chicago, Burlington, and Quincy Railroad Bridge (includes tributaries of the river from their mouths up to the first road or railroad bridge) ←. There is no minimum length limit on northern pike and the daily bag limit is 5. Motor trolling is permitted.
- **Mississippi River:** Is part of the Wisconsin-Minnesota boundary waters: See p. 52 for those regulations.

#### BURNETT

Burnett County is in the ceded territory (see page 8 for additional ceded territory information). Motor trolling is permitted county-wide. The county-wide minimum length limit on muskellunge is 40".

- **Dunham Lake:** The minimum length limit on northern pike is 26" and the daily bag limit is 2.
  - Hook and line fishing is open all year for all fish species except muskellunge, lake sturgeon, trout, paddlefish and threatened or endangered fish.
  - A identifies quality fishing opportunity

- Johnson Lake (S23, T40N, R16W) : There is no minimum length limit on largemouth or smallmouth bass.
- Namekagon River: Lake sturgeon season is closed all year.
- St. Croix River (including flowages): Lake sturgeon season is closed all year. Where the St.Croix River forms the boundary between Wisconsin and Minnesota, boundary water regulations apply. See those regulations on p. 52.
- Totagatic River: Lake sturgeon season is closed all year.
- Webb Lake: Southern Bass Management Zone regulations apply. (See Page 8).

#### CALUMET

The county-wide daily bag limit on catfish is 25, of which only two may be flathead catfish.

• Lake Winnebago: Motor trolling is permitted. Hook and line fishing is open all year for all fish species except muskellunge, northern pike, lake sturgeon, trout, paddlefish and threatened or endangered fish. There is no minimum length limit on walleye. Sauger may not be harvested.

#### **CHIPPEWA**

Chippewa County is in the ceded territory (see page 8 for additional ceded territory information).

- Chain Lake: Motor trolling is permitted.
- Chippewa River, Cornell Flowage, Old Abe Lake, Lake Wissota, and Chippewa Falls Flowage (includes tributaries of the river from their mouths upstream to the first dam or lake): There is no minimum length limit on walleye, but walleye from 14" through 18" may not be kept, and only one fish over 18" is allowed. The minimum length limit on muskellunge is 40" from Holcombe flowage upstream. Motor trolling is permitted, but only up to the first road, bridge or railroad bridge.
- Dark Lake (T32N,R8W): The minimum length limit on largemouth and smallmouth bass is 18" and the daily bag limit is 1. There is no minimum length limit on walleye, but walleye from 14" through 18" may not be kept, and only one fish over 18" is allowed. The daily bag limit on panfish is 10 in total.
- ☆ Holcombe Flowage (includes tributaries of the flowage from their mouths upstream to the first dam or lake: There is no minimum length limit on walleye, but walleye from 14" through 18" may not be kept, and only one fish over 18" is allowed. The minimum length limit on muskellunge is 40" on the flowage and the Chippewa River , the Jump River, and to State Hwy 194 on Main Creek. Motor trolling is permitted in the flowage including tributaries up to the first road or railroad bridge.
- Jump River (includes tributaries from their mouths upstream to the first dam or lake): There is no minimum length limit on walleye, but walleye from 14" through 18" may not be kept, and only one fish over 18" is allowed. The minimum length limit on muskellunge is 40".
- Long Lake (T32N,R8W) including Herde Lake: Motor trolling is permitted. There is no minimum length limit on walleye, but walleye from 14" through 18" may not be kept, and only one fish over 18" is allowed. The minimum length limit on largemouth and smallmouth bass is 18" and the daily bag limit is 1. The daily bag limit on panfish is 10 in total.
- Yellow River downstream from the Suetlik Dam at Cadott (includes tributaries from their mouths upstream to the first dam or lake): There is no minimum length limit on walleye, but walleye from 14" through 18" may not be kept, and only one fish over 18" is allowed.

#### CLARK

Clark County is in the ceded territory (see page 8 for additional ceded territory information).

- ☆ Lake Arbutus: Motor trolling is permitted. The minimum length limit on muskellunge is 40".
- A Black River (including East Fork): The minimum length limit on muskellunge is 40".
- ☆ Mead Lake: The minimum length limit on muskellunge is 40".
- A Rock Dam Lake: The minimum length limit on muskellunge is 40".

## COLUMBIA

- Baraboo River: 🕶.
- Crawfish River (including impoundments and sloughs): •.
- Fox River (downstream from the west highway crossing of state highway 33 at Portage): ••.
- Long Lake: •.
- A Park Lake: The minimum length limit on muskellunge is 40".
- Silver Lake: The minimum length limit on walleye is 18" with a daily bag limit of 3. The minimum length limit on muskellunge is 40".
- ☆ Spring Lake: The minimum length limit on muskellunge is 40".
- ☆ Swan Lake: The minimum length limit on muskellunge is 40".
- Wisconsin River (including Lake Wisconsin, all impoundments and sloughs):
   Motor trolling is permitted. The open season includes tributaries upstream to the first highway bridge. The daily bag limit for catfish is 25 except upstream from the dam at Wisconsin Dells, where the daily bag limit is 10. The season for catfish is open all year except from the Prairie du Sac Dam downstream to the railroad bridge at Sauk City where the open season is May 1 through November 30. From the Wisconsin Dells Dam upstream, the minimum length limit on northern pike is 32" and the daily bag limit is 1. Upstream from the Prairie du Sac Dam, the minimum length limit on walleye and sauger is 15", but fish from 20" through 28" may not be kept and only one fish over 28" is allowed. Below the Prairie du Sac Dam, the minimum length limit on walleye is 18"and on sauger or hybrids is 15" with a daily bag limit of 3 in total.

#### CRAWFORD

- **Mississippi River:** Is part of the Wisconsin-Iowa boundary waters. See regulations on p. 54.
- Wisconsin River: ←. Motor trolling is permitted. The open season includes tributaries upstream to the first highway bridge. The daily bag limit on catfish is 25. The minimum length limit on walleye and sauger or hybrids is 18" and 15", respectively, and the daily bag limit is 3 in total.

Hook and line fishing is open all year for all fish species except muskellunge, lake sturgeon, trout, paddlefish and threatened or endangered fish.

☆ identifies quality fishing opportunity

#### DANE

Motor trolling is permitted county-wide.

- Busseyville(Koshkonong) Creek downstream from Co. Hwy. B: •.
- ☆ Fish Lake: The minimum length limit on largemouth and smallmouth bass is 18" with a daily bag limit of 1.
- Lake Koshkonong: •.
- ☆ Lake Mendota including Sixmile Creek (downstream from Hwy. 19 in Section 8), Pheasant Branch Creek (downstream from Hwy. M), Yahara River (downstream from Hwy. 19), Cherokee Lake, and Warner Park Lagoons: The minimum length limit on largemouth and smallmouth bass is 18" with a daily bag limit of 1. The minimum length limit on northern pike is 40" with a daily bag limit of 1. The minimum length limit on walleye and sauger is 18" with a daily bag limit of 3.
- A Lake Monona: The minimum length limit on muskellunge is 45".
- A Mud Lake (NW corner of Dane Co., west of Fish Lake; S3&4,T9N,R7E): The minimum length limit on largemouth and smallmouth bass is 18" with a daily bag limit of 1.
- Lake Waubesa: The minimum length limit on muskellunge is 45".
   Lake Wingra: The minimum length limit on muskellunge is 45".
- Wisconsin River: A. The open season includes tributaries upstream to the first highway bridge. The daily bag limit for catfish is 25. The season for catfish is open all year except from the Prairie du Sac Dam downstream to the railroad bridge at Sauk City, where the open season for catfish is May 1 through November 30. The minimum length limit on walleye is 18" and on sauger or hybrids is 15" with a daily bag limit of 3 in total.

#### DODGE

- **Beaver Dam Lake:** Motor trolling is permitted. *The minimum length limit on walleye* is 18" with a daily bag limit of 3.
- Beaver Dam River (downstream from the dam in the city of Beaver Dam): •.
- Crawfish River: 🕶.
- Fox Lake: Motor trolling is permitted. The minimum length limit on walleye is 18" with a daily bag limit of 3. The minimum length limit on bass is 18" with a daily bag limit of 1. The minimum length limit on northern pike is 32" with a daily bag limit of 1.
- Lake Sinissippi: Motor trolling is permitted. •.
- Lost Lake: •.
- Rock River (excluding the waters within the Horicon National Wildlife Refuge): ••.
- Rubicon River: ••.
- Wildcat River: ••.

#### DOOR

- Clarks Lake: Motor trolling is permitted.
- Kangaroo Lake: Motor trolling is permitted.
- Lake Michigan, Green Bay and Sturgeon Bay—See the Lake Michigan regulations on p. 58.
- Tributaries to Lake Michigan and Green Bay: See the tributary regulations on p. 55.

# DOUGLAS

Douglas County is in the ceded territory (see page 8 for additional ceded territory information). Motor trolling is permitted county-wide. Tributaries to Lake Superior have special regulations for walleye, sauger, and northern pike. See the Lake Superior regulations on p. 60.

Allouez Bay: Is part of the Wisconsin-Minnesota boundary waters. See those regulations on p. 52.

- A Bond Lake: The minimum length limit on northern pike is 32" and the daily bag limit is 1.
- **Beauregard Lake:** There is no minimum length limit on walleye, but only one fish over 14" is allowed. The daily bag limit on walleye is 5.
- ☆ Eau Claire Lake, Lower: The minimum length limit on muskellunge is 40".
- **Kimballs Bay:** Is part of the Wisconsin-Minnesota boundary waters. See those regulations on p. 52.
- Lake Superior (excluding Allouez Bay, Little Pokegema Bay, Pokegema Bay, and Kimballs Bay): See the Lake Superior regulations on p. 60.
- Little Pokegema Bay: Is part of the Wisconsin-Minnesota boundary waters. See those regulations on p. 52.
- Lyman Lake: There is no minimum length limit on walleye.
- Minnesuing Lake: There is no minimum length limit on walleye.
- Aremadji River: The muskellunge season is open from May 29 through March 1, and there is a minimum length limit of 40". The northern pike season is from May 15 through March 1, and there is a daily bag limit of 2. Lake sturgeon season is closed all year. Walleye and sauger season is open May 15 through March 1 with a daily bag limit of 2.
- ☆ Pokegema Bay: Is part of the Wisconsin-Minnesota boundary waters. See those regulations on p. 52.
- St. Croix River and Flowages: Lake sturgeon season is closed all year.
- St. Louis Bay: Is part of the Wisconsin-Minnesota boundary waters. See those regulations on p. 52.
- St. Louis River: Is part of the Wisconsin-Minnesota boundary waters. See those regulations on p. 52.
- **Superior Bay:** Is part of the Wisconsin-Minnesota boundary waters. See those regulations on p. 52.
- Totagatic River and Flowages: Lake sturgeon season is closed all year.

#### DUNN

Dunn County is partially in the ceded territory (see page 8 for additional ceded territory information).

- Chippewa River (includes tributaries from their mouths upstream to the first road or railroad bridge) ↔. Motor trolling is permitted
- Dunnville Bottoms: ••.
- Eau Galle River (downstream from L. Eau Galle): •.
- Lake Menomin: Motor trolling is permitted.
- Red Cedar River (from the Chippewa River to Lake Menomin): •.
- Tainter Lake: Motor trolling is permitted.

#### EAU CLAIRE

Eau Claire County is partially in the ceded territory (see page 8 for additional ceded territory information).

- Altoona Lake: Motor trolling is permitted.
- Chippewa River upstream of the Dells Pond Dam, including Dells Pond (includes tributaries from their mouths upstream to the first road or railroad bridge: Motor trolling is permitted. There is no minimum length limit on walleye, but walleye from 14" through 18" may not be kept, and only one fish over 18" is allowed.
  - Hook and line fishing is open all year for all fish species except muskellunge, lake sturgeon, trout, paddlefish and threatened or endangered fish.
  - ☆ identifies quality fishing opportunity

- Chippewa River downstream of the Dells Pond Dam (includes all tributaries of the river from their mouths upstream to the first road or railroad bridge): 
   Motor trolling is permitted. The minimum length limit on walleye and sauger is 15".
- Eau Claire Lake: Motor trolling is permitted.
- Eau Claire River (from the Altoona Dam downstream): •.

#### FLORENCE

Florence County is in the ceded territory (see page 8 for additional ceded territory information).

- Brule River (and its flowages): Is part of the Wisconsin-Michigan boundary waters. See those regulations on either p. 50 or consult the 2004-2005 Trout Fishing Regulations and Guide.
- Halsey Lake: Motor trolling is permitted.
- **Menominee River (and its flowages):** Is part of the Wisconsin-Michigan boundary waters. See those regulations on p. 50.
- **Patten Lake:** There is no minimum length limit on walleye, but only one fish over 14" is allowed.

#### FOND DU LAC

The county-wide daily bag limit on catfish is 25, of which only two may be flathead catfish.

- Fond du Lac River (within the Fond du Lac city limits): Hook and line fishing is open all year for all fish species except muskellunge, northern pike, lake sturgeon, trout, paddlefish and threatened or endangered fish. There is no minimum length limit on walleye. Sauger may not be harvested.
- Forest Lake: Catch and release only for largemouth bass, smallmouth bass, walleye, and northern pike.
- Lake Winnebago: Motor trolling is permitted. There is no minimum length limit on walleye. Sauger may not be harvested. Hook and line fishing is open all year for all fish species except muskellunge, northern pike, lake sturgeon, trout, paddlefish and threat-ened or endangered fish.
- Mullet Lake: . *There is no minimum length limit on walleye.*
- Rock River: 🛀.

#### FOREST

Forest County is in the ceded territory (see page 8 for additional ceded territory information).

- **Brule River:** Is part of the Wisconsin-Michigan boundary waters. See those regulations on either p. 50 or consult the *2004-2005 Trout Fishing Regulations and Guide*.
- ☆ Butternut Lake: Motor trolling is permitted. There is no minimum length limit on walleye, but walleye from 14" through 18" may not be kept, and only one fish over 18" is allowed. The minimum length limit on northern pike is 32" and the daily bag limit is 1.
- ☆ Crane Lake: The minimum length limit on walleye is 18" with a daily bag limit of 3. After June 18, the minimum length limit on largemouth and smallmouth bass is 18" and the daily bag limit is 1.
- ☆ Franklin Lake: Motor trolling is permitted. There is no minimum length limit on walleye, but walleye from 14" through 18" may not be kept, and only one fish over 18" is allowed. The minimum length limit on northern pike is 32" and the daily bag limit is 1.
- ☆ Julia Lake (S12, T38N, R11E): There is no minimum length limit on walleye. The minimum length limit on muskellunge is 40".

- Lake Lucerne: Motor trolling is permitted. The minimum length limit on walleye is 18" with a daily bag limit of 3.
- Lake Metonga: Motor trolling is permitted.
- Luna Lake: After June 18, the minimum length limit on largemouth and smallmouth bass is 18" and the daily bag limit is 1.
- McKinley Lake: After June 18, the minimum length limit on largemouth and smallmouth bass is 18" and the daily bag limit is 1.
- Pickerel Lake: Motor trolling is permitted. The minimum length limit on walleye is 18" with a daily bag limit of 3. After June 18, the minimum length limit on largemouth and smallmouth bass is 18" and the daily bag limit is 1.
- Pine Lake: Motor trolling is permitted.
- A Riley Lake: The minimum length limit on muskellunge is 40".
- A Roberts Lake: The minimum length limit on muskellunge is 40".
- **Stevens Lake:** The minimum length limit on northern pike is 26" and the daily bag limit is 2.
- ☆ Three Johns Lake: After June 18, the minimum length limit on largemouth and smallmouth bass is 18" and the daily bag limit is 1.
- ☆ Trump Lake: After June 18, the minimum length limit on largemouth and smallmouth bass is 18" and the daily bag limit is 1.
- ☆ White Deer Lake: After June 18, the minimum length limit on largemouth and smallmouth bass is 18" and the daily bag limit is 1.
- ☆ Windfall Lake: After June 18, the minimum length limit on largemouth and smallmouth bass is 18" and the daily bag limit is 1.
- **Wabikon Lake:** Motor trolling is permitted. The minimum length limit on muskellunge is 40".

#### GRANT

Motor trolling is permitted county-wide.

- **Mississippi River:** Is part of the Wisconsin-Iowa Boundary Water. See the regulations on p. 54.
- Wisconsin River: •. The open season includes tributaries upstream to the first highway bridge. Catfish have a daily bag limit of 25. The minimum length limit on walleye is 18" and on sauger or hybrids is 15" with a daily bag limit of 3 in total.

#### GREEN

• Pecatonica River: ••.

# **GREEN LAKE**

The county-wide daily bag limit on catfish is 25, of which only two may be flathead catfish.

- ☆ Big Green Lake: Motor trolling is permitted. It is illegal to fish through the ice using minnows (dead or alive or as cut bait) in water 50 or more feet deep (measured from surface to bottom). The minimum length limit on muskellunge is 40".
- Fox River (below the first dam upstream from Princeton): Motor trolling is permitted. Hook and line fishing is open all year for all fish species except muskellunge, northern pike, lake sturgeon, trout, paddlefish and threatened or endangered fish. There is no minimum length limit on walleye. Sauger may not be harvested. Lake sturgeon season is closed all year.
  - Hook and line fishing is open all year for all fish species except muskellunge, lake sturgeon, trout, paddlefish and threatened or endangered fish.
  - A identifies quality fishing opportunity

- Fox River (above the first dam upstream from Princeton): ←. Motor trolling is permitted.
- Lake Maria: . Motor trolling is permitted.
- Puckyan River: . There is no minimum length limit on walleye.

#### IOWA

Motor trolling is permitted county-wide.

- ☆ Blackhawk Lake: The minimum length limit on walleye, sauger, and their hybrids is 18" with a daily bag limit of 3.
- Cox Hollow Lake: The minimum length limit on walleye, sauger, and their hybrids is 18" with a daily bag limit of 3. The daily bag limit on panfish is 10 in total.
- ☆ Twin Valley Lake: The minimum length limit on walleye, sauger, and their hybrids is 18" with a daily bag limit of 3. The minimum length limit on muskellunge and northern pike is 40" with a daily bag limit of 1 each. Catch and release only for largemouth and smallmouth bass. There is no daily bag limit on panfish.
- Pecatonica River (East Branch-downstream from the bridge at STH 39 1/2 mile east of Hollandale): ••.
- Wisconsin River: •. The open season includes tributaries upstream to the first highway bridge. Catfish have a daily bag limit of 25 fish. The minimum length limit on walleye is 18"and on sauger or hybrids is 15" with a daily bag limit of 3 in total.

#### IRON

Iron County is in the ceded territory (see page 8 for additional ceded territory information). Unless posted otherwise, the minimum length limit on walleye is 15" and the daily bag limit is 3 on all waters of the Lac du Flambeau reservation not listed below. Please check for notices at access points. In all other waters, unless posted, statewide walleye regulations (i.e., 15" minimum length, 5 bag) apply. Tributaries to Lake Superior have special regulations for walleye, sauger, and northern pike. See the Lake Superior regulations on p. 60.

- Bear River: There is no minimum length limit on walleye.
- **Bearskull Lake:** There is no minimum length limit on walleye, but only one fish over 14" is allowed. The daily bag limit on panfish is 10 in total.
- **Boot Lake:** There is no minimum length limit on walleye, but walleye from 14" through 18" may not be kept, and only one fish over 18" is allowed.
- ☆ Catherine Lake: There is no minimum length limit on walleye, but only one fish over 14" is allowed. The minimum length limit on muskellunge is 40".
- Cedar Lake: There is no minimum length limit on walleye, but only one fish over 14" is allowed. The minimum length limit on muskellunge is 40".
- Echo Lake: There is no minimum length limit on walleye, but only one fish over 14" is allowed.
- ☆ Evelyn Lake: After June 18, the minimum length limit on largemouth and smallmouth bass is 18" with a daily bag limit of 1.
- ☆ Fisher Lake: There is no minimum length limit on walleye, but only one fish over 14" is allowed. The minimum length limit on muskellunge is 40".
- Flambeau River (North Fork): There is no minimum length limit on walleye, but only one fish over 14" is allowed.
- ☆ Gile Flowage: There is no minimum length limit on walleye, but only one fish over 14" is allowed. After June 18, the minimum length limit on largemouth and smallmouth bass is 15" with a daily bag limit of 2. The minimum length limit on muskellunge is 40".

- ☆ Grand Portage: The minimum length limit on walleye is 18" with a daily bag limit of 3.
- Island Lake: There is no minimum length limit on walleye, but only one fish over 14" is allowed. The daily bag limit on panfish is 10 in total.
- Lake Six: The minimum length limit on northern pike is 26" and the daily bag limit is 2.
- Lake Superior: See the Lake Superior regulations on p. 60.
- Little Oxbow Lake: There is no minimum length limit on walleye, but only one fish over 14" is allowed.
- ☆ Long Lake: There is no minimum length limit on walleye, but walleye from 14" through 18" may not be kept, and only one fish over 18" is allowed. The minimum length limit on muskellunge is 40".
- McDermott Lake: There is no minimum length limit on walleye, but walleye from 14" through 18" may not be kept, and only one fish over 18" is allowed.
- Manitowish River: There is no minimum length limit on walleye.
- ☆ Mercer Lake: The minimum length limit on walleye is 18" with a daily bag limit of 3. The minimum length limit on muskellunge is 40".
- Montreal River (upstream to where it no longer forms the border between Wisconsin and Michigan): Is part of the Wisconsin-Michigan boundary waters. See those regulations on p. 50.
- Montreal River (West Branch): There is no minimum length limit on walleye, but only one fish over 14" is allowed.
- ☆ Moose Lake: The minimum length limit on muskellunge is 40".
- O'Brian Lake: After June 18, the minimum length limit on largemouth and smallmouth bass is 18" with a daily bag limit of 1.
- One Man Lake: After June 18, the minimum length limit on largemouth and smallmouth bass is 18" with a daily bag limit of 1.
- **Owl Lake:** There is no minimum length limit on walleye, but only one fish over 14" is allowed. The minimum length limit on muskellunge is 28".
- Oxbow Lake: There is no minimum length limit on walleye, but only one fish over 14" is allowed.
- ☆ Pine Lake: There is no minimum length limit on walleye, but only one fish over 14" is allowed. The minimum length limit on muskellunge is 40". The daily bag limit on panfish is 10 in total.
- **Randall Lake:** There is no minimum length limit on walleye, but only one fish over 14" is allowed.
- Sandy Beach Lake: There is no minimum length limit on walleye, but only one fish over 14" is allowed.
- Sherman Lake: There is no minimum length limit on walleye, but only one fish over 14" is allowed.
- **Spider Lake:** There is no minimum length limit on walleye, but only one fish over 14" is allowed. The daily bag limit on panfish is 10 in total.
- Springstead (Upper and Lower) Lakes: There is no minimum length limit on walleye, but only one fishover 14" is allowed. The minimum length limit on muskellunge is 40".
- ☆ Trude Lake: The minimum length limit for muskellunge is 40". There is no minimum length limit on walleye. There is a total combined bag limit of 10 for bluegill, crappie, pumpkinseed, and yellow perch. The minimum length limit on crappie is 10".
- Hook and line fishing is open all year for all fish species except muskellunge, lake sturgeon, trout, paddlefish and threatened or endangered fish.
- ☆ identifies quality fishing opportunity

- ☆ Turtle/Flambeau Flowage: There is no minimum length limit on walleye. The minimum length limit on muskellunge is 40". After June 18, the minimum length limit on largemouth and smallmouth bass is 15" with a daily bag limit of 2. There is a total combined bag limit of 10 for bluegill, crappie, pumpkinseed, and yellow perch. The minimum length limit on crappie is 10".
- **Turtle River (upstream of Echo Lake):** There is no minimum length limit on walleye, but only one fish over 14" is allowed.
- Wilson Lake: There is no minimum length limit on walleye. After June 18, largemouth bass have no minimum length limit, but largemouth bass from 12" through 16" may not be kept. The minimum length limit on muskellunge is 40".

#### JACKSON

- ☆ Lake Arbutus: Motor trolling is permitted. The minimum length limit on muskellunge is 40".
- Arbutus Canal: The minimum length limit on muskellunge is 40".
- A Black River (including east fork): The minimum length limit on muskellunge is 40".
- A Black River Flowage: The minimum length limit on muskellunge is 40".
- A Morrison Creek: The minimum length limit on muskellunge is 40".
- A Potter Flowage: The minimum length limit on muskellunge is 40".
- Lake Wazee: The daily bag limit on bass and walleye is 2 and the daily bag limit on panfish (bluegill, crappie, pumpkinseed, and yellow perch) is 10 in total.

#### JEFFERSON

- Bark River (from the dam at Hebron downstream): •.
- Bean Lake: ••.
- Busseyville (Koshkonong) Creek downstream from Co. Hwy. B: ••.
- Crawfish River: •.
- Goose Lake: •.
- Hahns Lake: 🕶.
- Lake Koshkonong: . Motor trolling is permitted.
- Mud Lake (at Koshkonong): ••.
- Red Cedar Lake: 🕶.
- Rock Lake: Motor trolling is permitted.
- Rock River: •.
- Scuppernong River (downstream from the dam at Palmyra): •.
- Waterloo Creek (downstream from the Malthouse Dam): .

#### JUNEAU

- Kilburn Flowage: ••. Motor trolling is permitted.
- Lemonweir River (including all impoundments and sloughs): ←. The minimum length limit on walleye and sauger is 15", but fish from 20" through 28" may not be kept and only one fish over 28" is allowed.
- ☆ Wisconsin River (including all impoundments and sloughs) : 
  . Motor trolling is permitted, except on that portion of the Castle Rock Flowage north of the Co. Hwy. G bridge. The minimum length limit on northern pike is 32" with a daily bag limit of 1. The minimum length limit on walleye and sauger is 15", but fish from 20" through 28" may not be kept and only one fish over 28" is allowed.
- Yellow River (including all impoundments and sloughs): •. The minimum length limit on walleye and sauger is 15", but fish from 20" through 28" may not be kept and only one fish over 28" is allowed.

# KENOSHA

- Certain waters in Kenosha Co. are designated as urban (or special) waters and have different regulations (see p. 16).
- Elizabeth Lake: Motor trolling is permitted.
- Fox River: 🕶.
- Lake Michigan: See the Lake Michigan regulations on p. 58.
- Tributaries to Lake Michigan: See the tributary regulations on p. 55.
- Silver Lake: The minimum length limit on northern pike is 32" with a daily bag limit of 1. The minimum length limit on largemouth and smallmouth bass is 18" and the daily bag limit is 1.
- Vern Wolf Lake: The minimum length limit on largemouth and smallmouth bass is 18" with a daily bag limit of 1. The daily bag limit on panfish is 10 in total.

# KEWAUNEE

- Lake Michigan: See the regulations on p. 58.
- Tributaries to Green Bay and Lake Michigan: See the tributary regulations on p. 55.

#### LA CROSSE

- La Crosse River (downstream from the Lake Neshonoc dam): •.
- **Mississippi River:** Is part of the Wisconsin-Minnesota boundary waters. See those regulations on p. 52.
- Neshonoc Lake: Motor trolling is permitted.

# LAFAYETTE

Motor trolling is permitted county-wide.

- Pecatonica River (entire East Branch and the West Branch from the US Hwy 151 bridge downstream, and from the junction of the East and West branches downstream): ••.
- Yellowstone River (downstream from the Yellowstone Lake Dam): ••.
- Yellowstone River (upstream from Co. Hwy F): Largemouth and smallmouth bass cannot be harvested (catch and release only).
- ☆ Yellowstone Lake (including the Yellowstone River from the lake upstream to Co. Hwy F): Catch and release only on northern pike, muskellunge, and their hybrids, and gar and bowfin. Walleye, sauger, their hybrids, largemouth and smallmouth bass, and channel and flathead catfish between 12" and 15" may be kept with a daily aggregate bag limit of 2 fish in total.

#### LANGLADE

Langlade County is in the ceded territory (see page 8 for additional ceded territory information).

- Enterprise Lake: There is no minimum length limit on walleye, but only one fish over 14" is allowed.
- Greater Bass Lake: After June 18, the minimum length limit on largemouth or smallmouth bass is 18" and the daily bag limit is 1.
- Horseshoe Lake (S17, T33N, R10E): There is no minimum length limit on largemouth or smallmouth bass.
  - Hook and line fishing is open all year for all fish species except muskellunge, lake sturgeon, trout, paddlefish and threatened or endangered fish.
  - ☆ identifies quality fishing opportunity

- Little Partridge Lake: There is no minimum length limit on largemouth or smallmouth bass.
- Jessie Lake: There is no minimum length limit on walleye, but only one fish over 14" is allowed.
- **McGee Lake:** There is an artificial lure only season on largemouth and smallmouth bass from May 1 to September 30 where there is no minimum length limit and the daily bag limit is 5 in total.
- Partridge Lake: There is no minimum length limit on largemouth or smallmouth bass.
- ☆ Pickerel Lake: Motor trolling is permitted. The minimum length limit on walleye is 18" with a daily bag limit of 3. After June 18, the minimum length limit on largemouth and smallmouth bass is 18" and the daily bag limit is 1.
- **Post Lake (Lower and Upper):** Motor trolling is permitted. The minimum length limit on northern pike is 26" with a daily bag limit of 2.
- **Rolling Stone Lake:** Motor trolling is permitted. The minimum length limit on walleye is 18" with a daily bag limit of 3.
- Rose Lake: There is no minimum length limit on walleye, but only one fish over 14" is allowed.
- Sawyer Lake: There is no minimum length limit on walleye, but only one fish over 14" is allowed. After June 18, largemouth and smallmouth bass have no minimum length limit but largemouth or smallmouth bass from 12" through 16" may not be kept.

#### LINCOLN

Lincoln County is in the ceded territory (see page 8 for additional ceded territory information).

- Stridge Lake: The minimum length limit on muskellunge is 40".
- A Deer Lake: The minimum length limit on muskellunge is 40".
- A Nokomis Lake: The minimum length limit on muskellunge is 40".
- **Pesabic Lake:** There is no minimum length limit on walleye, but only one fish over 14" is allowed.
- ☆ Rice River Flowage: The minimum length limit on muskellunge is 40".
- Spirit River Flowage: Motor trolling is permitted.

#### MANITOWOC

- Lake Michigan: See the Lake Michigan regulations on p. 58.
- Manitowoc River: The minimum length limit on northern pike is 26" and the daily bag limit is 2.
- Tributaries to Lake Michigan: See the tributary regulations on p. 55.

#### MARATHON

Marathon County is in the ceded territory (see page 8 for additional ceded territory information).

- ☆ Big Eau Pleine Reservoir (upstream to the 153 bridge): Motor trolling is permitted. The minimum length limit on northern pike is 32" and the daily bag limit is 1.
- Pike Lake: The minimum length limit on northern pike is 26" with a daily bag limit of 2.

#### MARINETTE

Marinette County is in the ceded territory (see page 8 for additional ceded territory information).

- Green Bay: Is part of Lake Michigan—See the regulations on p. 58.
- Tributaries to Green Bay: See the tributary regulations on p. 55.
- High Falls Reservoir: Motor trolling is permitted.
- Menominee River (and its flowages): is part of the Wisconsin-Michigan boundary waters. See those regulations on p. 50.
- Noquebay Lake: Motor trolling is permitted.
- **Peshtigo Flowage (Peshtigo Dam to the Potato Rapids Dam):** Northern Bass Zone regulations apply (see p. 8). The minimum length limit on northern pike is 26" and the daily bag limit is 2.

#### MARQUETTE

The county-wide daily bag limit on catfish is 25, of which only two may be flathead catfish.

- Buffalo Lake: . Motor trolling is permitted.
- Fox River (downstream from Buffalo Lake): ••. Motor trolling is permitted.
- Grand River (from the Grand River wildlife area dam downstream to the Fox River): ↔.
- Mason Lake: Motor trolling is permitted.
- Wood Lake: There is no minimum length limit on largemouth bass.

#### MENOMINEE

Menominee County is an Native American reservation. Find out about tribal policies at tribal headquarters. State laws apply to non-Native Americans fishing on the Menominee Reservation. All waters are closed to hook and line sturgeon fishing.

#### MILWAUKEE

Certain waters in Milwaukee County are designated as urban (or special) waters and have different regulations (see p. 16).

- Lake Michigan: See the Lake Michigan regulations on p. 58.
- Tributaries to Lake Michigan: See the tributary regulations on p. 55.

#### MONROE

- East Fork Lemonweir River (upstream to the Hwy 173 bridge): ↔. Walleye 20" through 28" may not be kept and only one fish over 28" is allowed.
- Fort McCoy Reservation: A fishing permit in addition to a Wisconsin fishing license or trout stamp privilege is required to fish reservation lands. Permits may be obtained by sending a self-addressed stamped envelope to: Directorate of Training and Mobilization, AFRC-FM-TMR-RB (permit sales), 110 East Headquarters Rd,

Hook and line fishing is open all year for all fish species except muskellunge, lake sturgeon, trout, paddlefish and threatened or endangered fish.

☆ identifies quality fishing opportunity

Fort McCoy, WI 54656-5162, (608/388-3337). Applications may also be obtained from www.mccoy.army.mil. Applications are available the end of February.

- Lemonweir River (including all sloughs and impoundments): The minimum length limit on walleye is 15", but fish 20" through 28" may not be kept and only one fish over 28" is allowed.
- South Fork Lemonweir River (upstream to the Tomah Dam): ←. The minimum length limit on walleye and sauger is 15", but fish 20" through 28" may not be kept and only one fish over 28" is allowed.

#### OCONTO

Oconto County is in the ceded territory (see page 8 for additional ceded territory information).

☆ Archibald Lake: The minimum length limit on muskellunge is 40".

- Anderson Lake: The minimum length limit on muskellunge is 40".
- Bear Lake: The minimum length limit on northern pike is 26" and the daily bag limit is 2.
- Christie Lake: Motor trolling is permitted.
- Green Bay: Is part of Lake Michigan. See the regulations on p. 58.
- John Lake: The minimum length limit on northern pike is 26" and the daily bag limit is 2.
- Tributaries to Green Bay: See the tributary regulations on p. 55.
- Machickanee Flowage (Stiles Pond): Motor trolling is permitted.
- **Munger Lake:** The minimum length limit on northern pike is 26" and the daily bag limit is 2.
- White Potato Lake: Motor trolling is permitted.

#### ONEIDA

Oneida County is in the ceded territory (see page 8 for additional ceded territory information).

- Alva Lake: There is no minimum length limit on walleye, but only one fish over 14" is allowed.
- ☆ Bearskin Lake: There is no minimum length limit on walleye, but only one fish over 14" is allowed. After June 18, the minimum length limit on largemouth and smallmouth bass is 18" with a daily bag limit of 1.
- ☆ Bridge Lake: The minimum length limit on muskellunge is 40".
- Buckskin Lake: There is no minimum length limit on walleye, but only one fish over 14" is allowed. The minimum length limit on muskellunge is 40".
- **Buffalo Lake:** There is no minimum length limit on walleye, but only one fish over 14" is allowed.
- ☆ Clear Lake (S16, T39N, R7E): The minimum length limit on muskellunge is 50".
- Columbus Lake: Motor trolling is permitted.
- ☆ Crescent Lake: There is no minimum length limit on walleye, but only one fish over 14" is allowed. After June 18, the minimum length limit on largemouth and smallmouth bass is 18" with a daily bag limit of 1.
- **Diamond Lake:** There is no minimum length limit on walleye, but only one fish over 14" is allowed.
- George Lake: There is no minimum length limit on walleye, but only one fish over 14" is allowed.
- **Hasbrook Lake:** There is no minimum length limit on walleye, but only one fish over 14" is allowed.
- **Katherine Lake:** There is no minimum length limit on walleye, but only one fish over 14" is allowed. The minimum length limit on muskellunge is 40".

- ☆ Julia Lake (S12, T38N, R11E): There is no minimum length limit on walleye. The minimum length limit on muskellunge is 40".
- Little Bass Lake (S15, T39N, R7E): Only artificial flies and lures may be used.
- Lost Lake: There is no minimum length limit on walleye, but only one fish over 14" is allowed.
- A Maple Lake: The minimum length limit on walleye is 18" and the daily bag limit is 3.
- Mercer Lake: There is no minimum length limit on walleye, but only one fish over 14" is allowed.
- Moen Chain (includes Moen, Second, Third, Fourth, Fifth Lakes, and connecting waters): There is no minimum length limit on walleye, but only one fish over 14" is allowed.
- **Muskellunge Lake:** There is no minimum length limit on walleye, but only one fish over 14" is allowed.
- ☆ Nokomis Lake (upstream to Prairie Rapids Road): The minimum length limit on muskellunge is 40".
- Oneida Lake: After June 18, the minimum length limit on largemouth and smallmouth bass is 18" with a daily bag limit of 1. There is no minimum length limit on walleye, but only one fish over 14" is allowed.
- Pelican Lake: After June 18, the minimum length limit on largemouth and smallmouth bass is 18" with a daily bag limit of 1. There is no minimum length limit on walleye, but only one fish over 14" is allowed.
- **Pine Lake:** There is no minimum length limit on walleye, but only one fish over 14" is allowed.
- ☆ Rainbow Flowage: Motor trolling is permitted. The minimum length limit on muskellunge is 40".
- ☆ Rice River Flowage: The minimum length limit on muskellunge is 40".
- Sevenmile Lake: There is no minimum length limit on walleye, but only one fish over 14" is allowed.
- Shishebogama Lake: Unless posted otherwise, the minimum length limit on walleye is 18" and the daily bag limit is 3.
- Soo Lake: There is no minimum length limit on walleye, but only one fish over 14" is allowed.
- **Squash Lake:** There is no minimum length limit on walleye, but only one fish over 14" is allowed.
- **Squirrel Lake:** There is no minimum length limit on walleye, but only one fish over 14" is allowed.
- ☆ Stella Lake: After June 18, the minimum length limit on largemouth and smallmouth bass is 18" and the daily bag limit is 1. The minimum length limit on walleye is 18" with a daily bag limit of 3. The minimum length limit on muskellunge is 40".
- Sugar Camp Chain (includes Dam, Sand, Echo, Chain, Stone Lakes, and connecting waters): There is no minimum length limit on walleye, but only one fish over 14" is allowed.
- Sugar Camp Lake: Motor trolling is permitted.
- Three Lakes Chain and connecting waters (includes Big, Big Fork, Big Stone, Crystal, Deer, Dog, Fourmile, Island, Laurel, Little Fork, Long, Medicine, Moccasin, Planting Ground, Rangeline, Round, Spirit, Townline, Virgin (S11,T38N, R11E), and Whitefish Lakes): Walleye from 14" through 18" may not be kept. There is a daily bag limit of 3 walleye with only one fish over 18" allowed.

 = Hook and line fishing is open all year for all fish species except muskellunge, lake sturgeon, trout, paddlefish and threatened or endangered fish.

☆ identifies quality fishing opportunity

- Thunder Lake (T38N, R10E): Motor trolling is permitted. The minimum length limit on walleye is 18" with a daily bag limit of 3.
- ☆ Two Sisters Lake: The minimum length limit on muskellunge is 40".
- Virgin Lake: There is no minimum length limit on walleye, but only one fish over 14"is allowed.
- Wisconsin River downstream from the Rhinelander Paper Company Dam in Rhinelander (including all impoundments and sloughs): ••.
- Willow Flowage: Motor trolling is permitted.

#### OUTAGAMIE

The county-wide daily bag limit on catfish is 25, of which only two may be flathead catfish.

- Embarrass River: Hook and line fishing is open all year for all fish species except muskellunge, northern pike, lake sturgeon, trout, paddlefish and threatened or endangered fish. There is no minimum length limit on walleye. Sauger may not be harvested. The minimum length limit on northern pike is 26" with a daily bag limit of 2.
- Fox River: •. Motor trolling is permitted. There is no minimum length limit on walleye or sauger from the De Pere Dam upstream to the Neenah-Menasha Dam.
- **Shioc River:** Hook and line fishing is open all year for all fish species except muskellunge, northern pike, lake sturgeon, trout, paddlefish and threatened or endangered fish. There is no minimum length limit on walleye. Sauger may not be harvested . The minimum length limit on northern pike is 26" with a daily bag limit of 2.
- Wolf River: Hook and line fishing is open all year for all fish species except muskellunge, northern pike, lake sturgeon, trout, paddlefish and threatened or endangered fish. There is no minimum length limit on walleye. Sauger may not be harvested. The minimum length limit on northern pike is 26" with a daily bag limit of 2. Lake sturgeon season is closed all year.

#### OZAUKEE

Certain waters in Ozaukee County are designated as urban (or special) waters and have different regulations (see p. 16).

- Lake Michigan: See the Lake Michigan regulations on p. 58.
- Tributaries to Lake Michigan: See the tributary regulations on p. 55.

#### PEPIN

- Chippewa River upstream of the Chicago, Burlington, and Quincy railroad bridge (includes tributaries upstream to the first road or railroad bridge). ←. There is no minimum length limit on northern pike and the daily bag limit is 5. Motor trolling is permitted
- Eau Galle River: 🕶.
- Lake Pepin: is part of the Wisconsin-Minnesota boundary waters. See those regulations on p. 52.
- **Mississippi River:** is part of the Wisconsin-Minnesota boundary waters. See those regulations on p. 52.
- Thompson Lake: The daily bag limit on panfish is 10 in total.

#### PIERCE

- **Mississippi River (Including Lake Pepin):** From its confluence with the St. Croix River downstream, is part of the Wisconsin-Minnesota boundary waters. See those regulations on p. 52.
- St. Croix River: is part of the Wisconsin-Minnesota boundary waters. See those regulations on p. 52.

#### POLK

Polk County is in the ceded territory (see page 8 for additional ceded territory information). Motor trolling is permitted county-wide. The county-wide minimum length limit on muskellunge is 40".

- **Balsam Lake:** The minimum length limit on northern pike is 26" and the daily bag limit is 2. There is no minimum length limit on largemouth or smallmouth bass, but only 1 fish less than 14" is allowed.
- **Big Round Lake:** There is no minimum length limit on largemouth or smallmouth bass, but only 1 fish less than 14" is allowed.
- **Largon Lake:** The minimum length limit on northern pike is 32" and the daily bag limit is 1.
- Long Lake: The minimum length limit on northern pike is 26" and the daily bag limit is 2.
- Loveless Lake: The minimum length limit on northern pike is 26" and the daily bag limit is 2.
- St. Croix River: is part of the Wisconsin-Minnesota boundary waters. See those regulations on p. 52.

# PORTAGE

County-wide (except the Wisconsin River including all impoundments and sloughs, and Little Eau Pleine Flowage) length limit on northern pike is 26" with a daily bag limit of 2.

- Bass Lake: ••.
- Jacqueline Lake: The minimum length limit on largemouth and smallmouth bass is 18" with a daily bag limit of 1. The minimum length limit on northern pike is 32" with a daily bag limit of 1.
- Little Eau Pleine Flowage: Motor trolling is permitted east of Co. Hwy. O. There is no minimum length limit on northern pike and the daily bag limit is 5.
- Mill Creek: •.
- Pleasant Lake: 🗨.
- ☆ Wisconsin River (including all impoundments and sloughs): ●. Motor trolling is permitted. The minimum length limit on walleye and sauger is 15", but fish from 20" through 28" may not be kept and only one fish over 28" is allowed. There is no minimum length limit on northern pike and the daily bag limit is 5 on Lake DuBay. Downstream from the Lake DuBay Dam, the minimum length limit on northern pike is 32" with a daily bag limit of 1. From the Stevens Point Flowage Dam to the AlTech Park spillway, the minimum length limit on largemouth and smallmouth bass is 18" with a daily bag limit of 1.

#### PRICE

Price County is in the ceded territory (see page 8 for additional ceded territory information).

- ☆ Bass Lake: After June 18, the minimum length limit on largemouth and smallmouth bass is 18" with a daily bag limit of 1.
- Bass Lake (West of Park Falls): There is no minimum length limit on walleye.
- Butternut Lake: There is no minimum length limit on walleye.
- Cochram Lake: After June 18, there is no minimum length limit on largemouth and smallmouth bass.
  - Hook and line fishing is open all year for all fish species except muskellunge, lake sturgeon, trout, paddlefish and threatened or endangered fish.
  - ☆ identifies quality fishing opportunity

- Flambeau River (North and South Fork, including flowages): There is no minimum length limit on walleye, but only one fish over 14" is allowed.
- Jump River, North Fork and South Fork (including tributaries to first dam or lake): There is no minimum length limit on walleye, but walleye from 14" through 18" may not be kept, and only one fish over 18" is allowed. North Fork and South Fork upstream to Big Falls: The minimum length limit on muskellunge is 40".
- Long Lake (Boyd's): There is no minimum length limit on walleye.
- Musser Flowage: There is no minimum length limit on walleye.
- Newman Lake: The daily bag limit on panfish is 10 in total.
- North Spirit Lake: There is no minimum length limit on walleye, but walleye from 14" through 18" may not be kept, and only one fish over 18" is allowed.
- Phillips Chain (Includes Lac Sault Dore, the Elk River from Lac Sault Dore upstream to Musser Dam, Long Lake, Wilson Lake, Elk Lake, and Duroy Lake): There is no minimum length limit on walleye.
- Pike Lake Chain (includes Pike, Round, Turner, and Amik Lakes): There is no minimum length limit on walleye.
- Pike and Round Lakes: Motor trolling is permitted.
- ☆ Sailor Lake: After June 18, the minimum length limit on largemouth and smallmouth bass is 18" with a daily bag limit of 1.
- Solberg Lake: There is no minimum length limit on walleye.
- **Spirit Lake:** There is no minimum length limit on walleye, but walleye from 14" through 18" may not be kept, and only one fish over 18" is allowed.
- **Thompson Lake:** There is no minimum length limit on walleye, but walleye from 14" through 18" may not be kept, and only one fish over 18" is allowed.
- Whitcomb Lake: There is no minimum length limit on walleye, but walleye from 14" through 18" may not be kept, and only one fish over 18" is allowed.
- ☆ Wilson Flowage: (This flowage is Northeast of Phillips in the Chequamegon National Forest. Don't confuse it with the Wilson Flowage west of Phillips.) The minimum length limit on northern pike is 32" with a daily bag limit of 1.

#### RACINE

Motor trolling is permitted, county wide. Certain waters in Racine County are designated as urban (or special) waters and have different regulations (see p. 16).

- A Browns Lake: The minimum length limit on largemouth bass is 16".
- ☆ Eagle Lake: The minimum length limit on largemouth and smallmouth bass is 18" with a daily bag limit of 1. The daily bag limit on panfish is 15 in total.
- Fox River (downstream from the dam at Waterford): •.
- Lake Michigan: See the Lake Michigan regulations on p. 58.
- Tributaries to Lake Michigan: See the tributary regulations on p. 55.
- **Rockland Lake:** There is no minimum length limit on largemouth bass, but bass from 12" through 16" may not be kept.
- White River (downstream from the Burlington Dam): •.

#### RICHLAND

Motor trolling is permitted county-wide.

- ☆ Lee Lake: The minimum length limit on walleye, sauger, and their hybrids is 18" with a daily bag limit of 3.
- Wisconsin River: •. The open season includes tributaries upstream to the first highway bridge. The daily bag limit on catfish is 25. The minimum length limit on walleye is 18" and on sauger or hybrids is 15" with a daily bag limit of 3 in total.

### ROCK

- Lake Koshkonong: ••. Motor trolling is permitted.
- Rock River: 🗠

## RUSK

Rusk County is in the ceded territory (see page 8 for additional ceded territory information). Motor trolling is permitted county-wide.

- Chippewa River (and tributaries to the first dam or lake): There is no minimum length limit on walleye, but walleye from 14" through 18" may not be kept, and only one fish over 18" is allowed. The minimum length limit on muskellunge is 40".
- ☆ Dairyland Flowage (upstream to Big Falls Dam): There is no minimum length limit on walleye, but only one fish over 14" is allowed. The minimum length limit on muskellunge is 40".
- Flambeau River upstream to Thornapple Flowage Dam (includes tributaries upstream to the first dam or lake): There is no minimum length limit on walleye, but walleye from 14" through 18" may not be kept, and only one fish over 18" is allowed. *The minimum length limit on muskellunge is 40".*
- Flambeau River and impoundments upstream from Thornapple Flowage Dam; South Fork and tributaries to the first dam or lake: There is no minimum length limit on walleye, but only one fish over 14" is allowed.
- Holcombe Flowage: There is no minimum length limit on walleye, but walleye from 14" through 18" may not be kept, and only one fish over 18" is allowed. The minimum length limit on muskellunge is 40".
- Jump River (and tributaries to the first dam or lake): There is no minimum length limit on walleye, but walleye from 14" through 18" may not be kept, and only one fish over 18" is allowed. The minimum length limit on muskellunge is 40".
- Main Creek: From State Hwy. 194 downstream, the minimum length limit on muskellunge is 40".
- ☆ **Murphy Flowage:** The minimum length limit on largemouth and smallmouth bass is 18". The minimum length limit on northern pike is 26" and the daily bag limit is 2. The daily bag limit on panfish is 10 in total.
- A Sand Lake: The minimum length limit on walleye is 18" with a daily bag limit of 3.
- ☆ Potato Lake: The minimum length limit on muskellunge is 40".

## SAUK

- Baraboo River: •.
- ☆ Devils Lake: The minimum length limit on northern pike is 32" and the daily bag limit is 1.
- \* Lake Redstone: Motor trolling is permitted. The minimum length limit on muskellunge is 40".
- ☆ Wisconsin River (including Lake Wisconsin, all impoundments and sloughs):
   ➡. Motor trolling is permitted. The open season includes tributaries upstream to the first highway bridge. The daily bag limit for catfish is 25 except upstream from the dam at Wisconsin Dells, where the daily bag limit is 10. The season for catfish is open all year except from the Prairie du Sac Dam downstream to the railroad bridge at Sauk City where the open season is May 1 through November 30. From the Wisconsin Dells Dam upstream, the minimum length limit on northern pike is 32"
- Hook and line fishing is open all year for all fish species except muskellunge, lake sturgeon, trout, paddlefish and threatened or endangered fish.
- ☆ identifies quality fishing opportunity

with a daily bag limit of 1. Upstream from the Prairie du Sac Dam, there is a 15" minimum length limit on walleye and sauger, but fish from 20" through 28" may not be kept and only one fish over 28" is allowed. Downstream of the Prairie du Sac Dam, the minimum length limit on walleye is 18" and on sauger or hybrids is 15" with a daily bag limit of 3 in total.

#### SAWYER

Sawyer County is in the ceded territory (see page 8 for additional ceded territory information).

- Birch Lake: The daily bag limit of panfish is 25, of which only 10 can be bluegill.
- Black Lake: After June 18, the minimum length limit on largemouth and smallmouth bass is 18" with a daily bag limit of 1. The minimum length limit on muskellunge is 28".
- Black Dan Lake: The minimum length limit on walleye is 28" with a daily bag limit of 1.
- **Big Chetac Lake:** Motor trolling is permitted. The daily bag limit of panfish is 25, of which only 10 can be bluegill.
- Brunet River (from State Highway 70 bridge downstream to the Chippewa River, including Winter Flowage): The minimum length limit on muskellunge is 40". From the Lake Loretta Dam downstream and including Lake Winter, there is no minimum length limit on walleye, but walleye from 14" through 18" may not be kept, and only one fish over 18" is allowed.
- Chief River, North Fork (downstream to Mud Lake): The minimum length limit on muskellunge is 28".
- Chippewa Flowage: There is no minimum length limit on walleye. From May 1 to November 30 the daily bag limit for panfish is 25 in total of which no more than 15 can be crappie. A winter fishery exists (panfish only) from December 1 to March 6 with a daily bag limit of 15 panfish in total with the harvest of crappie strictly prohibited. The minimum length limit on muskellunge is 45".
- ☆ Chippewa River: There is no minimum length limit on walleye from the Arpin Dam upstream inlcuding the Radisson Flowage, on the East Fork of the Chippewa River to the Ashland County line including Barker, Hunter, and Blaisdell lakes, and upstream to the west boundary of S33, T42N, R5W on the West Fork of the Chippewa River including Moose Lake. From the Winter Dam downstream including all tributaries upstream to the first dam or lake, the minimum length limit on muskellunge is 40".
- Chippewa River downstream from Radisson Flowage (includes tributaries to the first dam or lake): There is no minimum length limit on walleye, but walleye 14" through 18" may not be kept, and only one fish over 18" is allowed.
- Christner Lake: After June 18, the minimum length limit on largemouth and smallmouth bass is 18" with a daily bag limit of 1. The daily bag limit on panfish is 10 in total.
- Clear Lake: The minimum length limit on walleye is 28" with a daily bag limit of 1.
- Flambeau River (North and South Fork and tributaries to the first dam or lake): There is no minimum length limit on walleye, but only one fish over 14" is allowed.
- ☆ Grindstone Lake: Motor trolling is permitted. The minimum length limit on muskellunge is 50". There is no minimum length limit on walleye, but walleye from 14" through 18" may not be kept, and only one fish over 18" is allowed.
- Island Lake (S2, R39N, R5W): The minimum length limit on walleye is 28" with a daily bag limit of 1.
- ☆ Lac Courte Oreilles: Motor trolling is permitted. The minimum length limit on muskellunge is 50".
- **Moose Lake:** *T*he daily bag limit on panfish is 10 in total. The minimum length limit on muskellunge is 40". *There is no minimum length limit on walleye.*
- Mud/Callahan lakes (T41N, R7W): The minimum length limit on muskellunge is 28".
- Namekagon River (and flowages): Lake sturgeon season is closed all year.

- Nelson Lake: Motor trolling is permitted. The daily bag limit on panfish is 10 in total.
- $rac{lambda}{radisson}$  Flowage: The minimum length limit on muskellunge is 40".
- Round Lake: Motor trolling is permitted.
- Sand Lake: The minimum length limit on walleye is 28" with a daily bag limit of 1. The daily bag limit on panfish is 10 in total.
- Sissabagama Lake: The minimum length limit on muskellunge is 40". There is no minimum length limit on walleye. *The daily bag limit on panfish is 10 in total*.
- Teal River (From the Chippewa River upstream, including Lost Land Lake, the Teal River Flowage, and Teal Lake): There is no minimum length limit on walleye.
- Tiger Cat Chain (T41N, R7W): The minimum length limit on muskellunge is 28".
- Totagatic River (and flowages): Lake sturgeon season is closed all year.
- Whitefish Lake: Motor trolling is permitted.
- Windigo Lake: Motor trolling is permitted. There is no minimum length limit on walleye.
- ☆ Winter Lake: The minimum length limit on muskellunge is 40". There is no minimum length limit on walleye, but walleye from 14" through 18" may not be kept, and only one fish over 18" is allowed.

## SHAWANO

The county-wide daily bag limit on catfish is 25, of which only 2 may be flathead catfish.

- ☆ Cloverleaf lakes (includes Pine, Grass, and Round lakes): The minimum length limit for muskellunge is 40".
- Embarrass River (downstream from the Pella Dam): Hook and line fishing is open all year for all fish species except muskellunge, northern pike, lake sturgeon, trout, paddlefish and threatened or endangered fish. There is no minimum length limit on walleye. Sauger may not be harvested. The minimum length limit on northern pike is 26" with a daily bag limit of 2. Lake sturgeon season is closed all year.
- **Pella Pond:** The minimum length limit on northern pike is 26" and the daily bag limit is 2.
- A Red Lake (Upper and Lower): The minimum length limit on muskellunge is 40".
- Shawano Lake: Motor trolling is permitted. The minimum length limit on muskellunge is 40".
- ☆ Washington Lake: The minimum length limit on muskellunge is 40".
- Wolf River (downstream from the Shawano Paper Mill dam): Hook and line fishing is open all year for all fish species except muskellunge, northern pike, lake sturgeon, trout, paddlefish and threatened or endangered fish. There is no minimum length limit on walleye. Sauger may not be harvested. The minimum length limit on northern pike is 26" with a daily bag limit of 2. Lake sturgeon season is closed all year.
- \* Wolf River Pond (Upstream of the Shawano Paper Mill Dam to the Wisconsin Power and Light (Balsam Row) Dam and the Shawano Lake outlet upstream to the Shawano County Highway HHH bridge): The minimum length limit on muskellunge is 40".

## SHEBOYGAN

Certain waters in Sheboygan County are designated as urban (or special) waters and have different regulations (see p. 16).

- Lake Michigan: See the Lake Michigan regulations on p. 58.
  - Hook and line fishing is open all year for all fish species except muskellunge, lake sturgeon, trout, paddlefish and threatened or endangered fish.
  - ☆ identifies quality fishing opportunity

- Tributaries to Lake Michigan: See the tributary regulations on p. 55.
- Sheboygan Marsh (including Sheboygan Lake and its tributaries upstream to the first road crossing): ←. Motor trolling is permitted. There is no minimum length limit on northern pike and the daily bag limit is 5.

## ST. CROIX

St. Croix County is in the ceded territory (see page 8 for additional ceded territory information). The county-wide minimum length limit on muskellunge is 40".

- Cedar Lake: Motor trolling is permitted.
- Dry Dam Lake: The minimum length limit on largemouth and smallmouth bass is 18" with a daily bag limit of 1. The minimum length limit on northern pike is 32" with a daily bag limit of 1. The daily bag limit on panfish is 10 in total.
- St. Croix River (including Lake St. Croix): is part of the Wisconsin-Minnesota boundary waters. See those regulations on p. 52.
- Squaw Lake: The daily bag limit on panfish is 10 in total.

### TAYLOR

Taylor County is in the ceded territory (see page 8 for additional ceded territory information). Motor trolling is permitted countywide.

- **Diamond Lake:** There is no minimum length limit on walleye, but walleye from 14" through 18" may not be kept, and only one fish over 18" is allowed.
- Harper Lakes (North and South): There is no minimum length limit on walleye, but walleye from 14" through 18" may not be kept, and only one fish over 18" is allowed.
- Jump River (and tributaries to the first dam or lake): There is no minimum length limit on walleye, but walleye from 14" through 18" may not be kept, and only one fish over 18" is allowed. *The minimum length limit on muskellunge is 40"*.
- **Rib Lake:** There is no minimum length limit on walleye, but walleye from 14" through 18" may not be kept, and only one fish over 18" is allowed.
- Sackett Lake: There is no minimum length limit on walleye, but walleye from 14" through 18" may not be kept, and only one fish over 18" is allowed.
- Spirit and North Spirit lakes: There is no minimum length limit on walleye, but walleye from 14" through 18" may not be kept, and only one fish over 18" is allowed.

## TREMPEALEAU

• **Mississippi River:** Is part of the Wisconsin-Minnesota boundary waters. See those regulations on p. 52.

## VERNON

- ☆ Jersey Valley Lake: The minimum length limit on largemouth and smallmouth bass is 18" and the daily bag limit is 1.
- **Mississippi River:** Contains both Wisconsin-Minnesota (p. 52) and Wisconsin-Iowa (p. 54) boundary waters. The Minnesota-Iowa state line is approximately 1.3 miles north of Victory. Please see the proper regulations for those waters.

## VILAS

Vilas County is in the ceded territory (see page 8 for additional ceded territory information). Unless posted otherwise, the minimum length limit on walleye is 15" and the daily bag limit is 3 on all waters of the Lac du Flambeau reservation not listed below. Please check for notices at access points.

☆ Allequash Lake: The minimum length limit on muskellunge is 40".

- Amik Lake: There is no minimum length limit on walleye.
- Anvil Lake: There is no minimum length limit on walleye, but walleye from 14" through 18" may not be kept, and only one fish over 18" is allowed.
- Arbor Vitae Lakes (Big and Little): There is no minimum length limit on walleye, but only one fish over 14" is allowed.
- **Basin Lake:** is part of the Wisconsin-Michigan boundary waters. See those regulations on p. 50.
- **Big Lake (S13, T43N, R8E):** is part of the Wisconsin-Michigan boundary waters. See those regulations on p. 50.
- ☆ Big Lake (S4, T42N, R6E): The minimum length limit on muskellunge is 40". There is no minimum length limit on walleye, but only one fish over 14" is allowed. Catch and release only on largemouth and smallmouth bass.
- **Big Bateau Lake:** is part of the Wisconsin-Michigan boundary waters. See those regulations on p. 50.
- Big Crooked Lake (S12, T42N, R6E): There is no minimum length limit on walleye.
- **Big Crooked Lake (S22, T41N, R5E):** The minimum length limit on walleye is 18" with a daily bag limit of 3 unless posted otherwise.
- ☆ Big Muskellunge Lake: There is no minimum length limit on walleye, but only one fish over 14" is allowed. The minimum length limit on muskellunge is 40". After June 18, the minimum length limit on largemouth and smallmouth bass is 18" with a daily bag limit of 1.
- **Big Portage Lake:** There is no minimum length limit on walleye, but walleye from 14" through 18" may not be kept, and only one fish over 18" is allowed.
- **Birch Lake:** There is no minimum length limit on walleye, but only one fish over 14" is allowed.
- ☆ **Bittersweet Lake:** The daily bag limit for largemouth and smallmouth bass is zero (catch and release only!).
- **Boulder Lake:** There is no minimum length limit on walleye, but only one fish over 14" is allowed.
- **Buckskin Lake:** There is no minimum length limit on walleye, but only one fish over 14" is allowed.
- ☆ Crab Lake: There is no minimum length limit on walleye, but only one fish over 14" is allowed. The minimum length limit on muskellunge is 40".
- Crampton Lake: is part of the Wisconsin-Michigan boundary waters. See those regulations on p. 50.
- Crystal Lake (S1, T42N, R10E): is part of the Wisconsin-Michigan boundary waters. See those regulations on p. 50.
- **Cyrus Lake:** is part of the Wisconsin-Michigan boundary waters. See those regulations on p. 50.
- **Dead Pike Lake:** There is no minimum length limit on walleye, but only one fish over 14" is allowed.
- Eagle Chain and connecting waters (including Catfish, Cranberry, Duck, Eagle, Lynx, Otter, Scattering Rice, Voyageur, Watersmeet, Yellow Birch): There is no minimum length limit on walleye, but walleye from 14" through 18" may not be kept. There is a daily bag limit of 3 walleye with only one fish over 18" allowed.
- ☆ Ellerson Lakes (East and Middle): After June 18, the minimum length limit on largemouth and smallmouth bass is 18" with a daily bag limit of 1.
- Hook and line fishing is open all year for all fish species except muskellunge, lake sturgeon, trout, paddlefish and threatened or endangered fish.
- ☆ identifies quality fishing opportunity

- Emily Lake: There is no minimum length limit on walleye, but only one fish over 14" is allowed.
- Escanaba Lake: The season is open all year with no daily bag limit or length limit on any fish.
- Fishtrap Lake: There is no minimum length limit on walleye, but only one fish over 14" is allowed.
- Forest Lake: There is no minimum length limit on walleye, but walleye from 14" through 18" may not be kept, and only one fish over 18" is allowed. After June 18, the minimum length limit on largemouth and smallmouth bass is 18" with a daily bag limit of 1.
- **Found Lake:** The minimum length limit on walleye is 18" with a daily bag limit of 3.
- ☆ Gunlock Lake: After June 18, the minimum length limit on largemouth and smallmouth bass is 18" with a daily bag limit of 1. The minimum length limit on walleye is 18" with a daily bag limit of 3 unless posted otherwise.
- Harris Lake: There is no minimum length limit on walleye, but only one fish over 14" is allowed.
- **High Lake:** There is no minimum length limit on walleye, but only one fish over 14" is allowed.
- Jenny Lake: There is no minimum length limit on walleye.
- ☆ Kentuck Lake: The minimum length limit on muskellunge is 40". The minimum length limit on walleye is 28" and the daily bag limit is 1.
- Lac du Flambeau Chain: The minimum length limit on walleye is 18" with a daily bag limit of 3 unless posted otherwise.
- Lac Vieux Desert: is part of the Wisconsin-Michigan boundary waters. See those regulations on p. 50.
- Laura Lake: There is no minimum length limit on walleye, but only one fish over 14" is allowed.
- ☆ Little Bass Lake (S15, T40N R8E): After June 18, the minimum length limit on largemouth and smallmouth bass is 18" with a daily bag limit of 1.
- Little Presque Isle Lake: is part of the Wisconsin-Michigan boundary waters. See those regulations on p. 50.
- ☆ Little St. Germain: The minimum length limit on muskellunge is 45".
- Little Trout Lake: The minimum length limit on walleye is 18" with a daily bag limit of 3 unless posted otherwise.
- Lost Canoe Lake: There is no minimum length limit on walleye, but walleye from 14" through 18" may not be kept, and only one fish over 18" is allowed.
- Mamie Lake: is part of the Wisconsin-Michigan boundary waters. See those regulations on p. 50.
- Manitowish Chain (includes Alder, Clear, Fawn, Island, Little Star, Manitowish, Spider, Stone, Rest, Wild Rice Lakes, and Rice Creek upstream to County Hwy. K): There is no minimum length limit on walleye, but only one fish over 14" is allowed.
- Mill Lake: is part of the Wisconsin-Michigan boundary waters. See those regulations on p. 50.
- Mystery Lake: There is a continuous open season on all species.
- Nebish Lake: There is a continuous open season on all species. There is no minimum length limit on smallmouth bass, but smallmouth bass 9" through 12" may not be kept.
- North Crab Lake: There is no minimum length limit on walleye, but only one fish over 14" is allowed.
- Norwood Lake: is part of the Wisconsin-Michigan boundary waters. See those regulations on p. 50.
- \* **Oberlin Lake:** The daily bag limit on largemouth and smallmouth bass is zero (catch and release only!).
- Oxbow Lake: There is no minimum length limit on walleye, but only one fish over 14" is allowed.

- ☆ Pallette Lake: There is a continuous open season on all species. The minimum length limit on smallmouth bass is 16" and the daily bag limit is 2. The lake trout season is closed.
- Papoose Lake: After June 18, the minimum length limit on largemouth and smallmouth bass is 18" with a daily bag limit of 1. The minimum length limit on muskellunge is 40".
- Plum Lake (S9, T43N, R8E): is part of the Wisconsin-Michigan boundary waters. See those regulations on p. 50.
- ☆ Plum Lake (S36, T40N R7E): There is no minimum length limit on walleye, but walleye from 14" through 18" may not be kept, and only one fish over 18" is allowed. After June 18, the minimum length limit on largemouth and smallmouth bass is 18" with a daily bag limit of 1.
- **Presque Isle Chain (Including Presque Isle, Averill, Van Vleit):** There is no minimum length limit on walleye, but only one fish over 14" is allowed.
- ☆ Prong Lake: The daily bag limit on largemouth and smallmouth bass is zero (catch and release only!).
- Roach Lake (S7, T43N, R8E): is part of the Wisconsin-Michigan boundary waters. See those regulations on p. 50.
- Rock Lake: There is no minimum length limit on walleye, but only one fish over 14" is allowed.
- **Rush Lake:** There is no minimum length limit on walleye, but only one fish over 14" is allowed.
- ☆ Salsich Lake: After June 18, the minimum length limit on largemouth and smallmouth bass is 18" with a daily bag limit of 1.
- Sanford Lake: There is no minimum length limit on walleye.
- Sherman Lake: There is no minimum length limit on walleye, but only one fish over 14" is allowed.
- Smith Lake: The daily bag limit on largemouth and smallmouth bass is zero (catch and release only!).
- **Smoky Lake:** is part of the Wisconsin-Michigan boundary waters. See those regulations on p. 50.
- Sparkling Lake: After June 18, the minimum length limit on largemouth and smallmouth bass is 18" with a daily bag limit of 1. The minimum length limit on muskellunge is 40". The minimum length limit on walleye is 28" with a daily bag limit of 1.
- **Spruce Lake:** There is a continuous open season on all species. Only artificial flies and lures may be used. Largemouth bass season is open all year with a 12" minimum length limit and a daily bag limit of 2.
- **Squaw Lake:** There is no minimum length limit on walleye, but only one fish over 14" is allowed.
- Star Lake: There is no minimum length limit on walleye, but only one fish over 14" is allowed.
- **Stateline Lake:** is part of the Wisconsin-Michigan boundary waters. See those regulations on p. 50.
- **Tenderfoot Lake:** is part of the Wisconsin-Michigan boundary waters. See those regulations on p. 50.
- Trout Lake: There is a daily bag limit of 3 walleye. The minimum length limit on muskellunge is 45". The daily bag limit for whitefish and cisco is 10 in total. After June 18, the minimum length limit on largemouth and smallmouth bass is 18" with a daily bag limit of 1.
- Hook and line fishing is open all year for all fish species except muskellunge, lake sturgeon, trout, paddlefish and threatened or endangered fish.
- ☆ identifies quality fishing opportunity

- Turtle Lakes (North and South): There is no minimum length limit on walleye, but only one fish over 14" is allowed.
- ☆ Wabasso Lake: After June 18, the minimum length limit on largemouth and smallmouth bass is 18" with a daily bag limit of 1.
- West Bay Lake: is part of the Wisconsin-Michigan boundary waters. See those regulations on p. 50.
- ★ West Plum Lake: After June 18, the minimum length limit on largemouth and smallmouth bass is 18" with a daily bag limit of 1.
- ☆ White Sand Lake Hwy. K (T42N, R7E, S27): There is no minimum length limit on walleye, but walleye from 14" through 18" may not be kept, and only one fish over 18" is allowed. After June 18, the minimum length limit on largemouth and smallmouth bass is 18" with a daily bag limit of 1.
- ☆ Whitney Lake: After June 18, the minimum length limit on largemouth and smallmouth bass is 18" and the daily bag limit is 1. The minimum length limit on northern pike is 26" with a daily bag limit of 2.
- Wildwood Lake: Only artificial flies and lures may be used. Largemouth and smallmouth bass season closes November 15.

### WALWORTH

Certain waters in Walworth County are designated as urban (or special) waters and have different regulations (see p. 16).

- **Beulah Lake:** Motor trolling is permitted. There is no minimum length limit on largemouth and smallmouth bass, but bass from 12" through 16" may not be kept.
- Como Lake: Motor trolling is permitted.
- ☆ Delavan Lake: Motor trolling is permitted. The minimum length limit on walleye is 18" and the daily bag limit is 3. The minimum length limit on muskellunge is 40". The minimum length limit on northern pike is 32" with a daily bag limit of 1. The minimum length limit on largemouth and smallmouth bass is 18" and the daily bag limit is 1.
- ☆ Geneva Lake: Motor trolling is permitted. The minimum length limit on northern pike is 32" with a daily bag limit of 1.
- Lulu Lake: The daily bag limit on panfish is 10 in total. There is no minimum length limit on largemouth or smallmouth bass, but bass from 14" through 18" may not be kept, and only one fish over 18" is allowed with a daily bag limit of 3 in total.
- Whitewater Lake: Motor trolling is permitted.

## WASHBURN

Washburn County is in the ceded territory (see page 8 for additional ceded territory information). Motor trolling is permitted county wide. The county-wide minimum length limit on muskellunge is 40".

- Bass (Patterson) Lake (S17, T40N, R10W): There is no minimum length limit on walleye, but only one fish over 14" is allowed.
- Bear Trap Lake: There is no minimum length limit on largemouth and smallmouth bass.
- Birch Lake: The daily bag limit of panfish is 25, of which only 10 can be bluegill.
- Bridge Lake: There is no minimum length limit on largemouth and smallmouth bass.
- Deep Lake (southeast Washburn Co., just west of County Line Lake; T38N R10W S25): There is no minimum length limit on largemouth and smallmouth bass.
- Fawn Lake: There is no minimum length limit on largemouth and smallmouth bass.
- Mallard Lake: There is no minimum length limit on largemouth and smallmouth bass.
- Namekagon River (and flowages): Lake sturgeon season is closed all year.
- Otter Lake: There is no minimum length limit on largemouth and smallmouth bass.
- Sawmill Lake: There is no minimum length limit on largemouth and smallmouth bass.

- Shell Lake: There is no minimum length limit on walleye.
- Slim Lake: The minimum length limit on northern pike is 26" and the daily bag limit is 2.
- Telstar Lake: There is no minimum length limit on largemouth and smallmouth bass.
- Totagatic River (and flowages): Lake sturgeon season is closed all year.
- Unnamed Lake (S25, T38N, R10W): There is no minimum length limit on largemouth and smallmouth bass.
- Unnamed Lake (S24, T38N, R10W): There is no minimum length limit on largemouth and smallmouth bass.
- Wolf Lake: There is no minimum length limit on largemouth and smallmouth bass.

### WASHINGTON

Certain waters in Washington County are designated as urban (or special) waters and have different regulations (see p. 16).

- **Big Cedar Lake:** Motor trolling is permitted. The minimum length limit on northern pike is 40" with a daily bag limit of 1.
- **Gilbert Lake:** The minimum length limit on northern pike is 40" with a daily bag limit of 1.
- Lake Twelve: The minimum length limit on largemouth and smallmouth bass is 18" with a daily bag limit of 1. The daily bag limit on panfish is 10 in total.
- Pike Lake: Motor trolling is permitted.

## WAUKESHA

Motor trolling is permitted county-wide. Certain waters in Waukesha County are designated as urban (or special) waters and have different regulations (see p. 16).

- ☆ Big Muskego (including Bass Bay): The minimum length limit on bass is 18" with a daily bag limit of 1. The minimum length limit on panfish is 8" with a daily bag limit of 15 fish in total.
- **Eagle Spring Lake:** The daily bag limit on panfish is 10 in total. There is no minimum length limit on largemouth or smallmouth bass, but bass from 14" through 18" may not be kept, and only one fish over 18" is allowed with a daily bag limit of 3 in total.
- ☆ Lac LaBelle: The minimum length limit on walleye is 20" with a daily bag limit of 1. There is a closed season on flathead catfish. There is a total combined bag limit of 15 for bluegill, crappie, pumpkinseed, and yellow perch.
- **Oconomowoc Lake:** The minimum length limit on walleye is 18" with a daily bag limit of 3.

## WAUPACA

The county-wide daily bag limit on catfish is 25, of which only 2 may be flathead catfish.

- Brekke Lake: There is no minimum length limit on largemouth and smallmouth bass and the daily bag limit is 3, but bass from 14" through 18" may not be kept, and only one fish over 18" is allowed.
- Campbell Lake: 🕶.
- **Cincoe Lake:** Hook and line fishing is open all year for all fish species except muskellunge, northern pike, lake sturgeon, trout, paddlefish and threatened or endangered fish. There is no minimum length limit on walleye. Sauger may not be harvested. The minimum length limit on northern pike is 26" with a daily bag limit of 2.
  - Hook and line fishing is open all year for all fish species except muskellunge, lake sturgeon, trout, paddlefish and threatened or endangered fish.
  - ☆ identifies quality fishing opportunity

- **Embarrass River:** Hook and line fishing is open all year for all fish species except muskellunge, northern pike, lake sturgeon, trout, paddlefish and threatened or endangered fish. There is no minimum length limit on walleye. Sauger may not be harvested. The minimum length limit on northern pike is 26" with a daily bag limit of 2.
- Kinney Lake: •.
- Little Wolf River (downstream from the dam at Manawa): Hook and line fishing is open all year for all fish species except muskellunge, northern pike, lake sturgeon, trout, paddlefish and threatened or endangered fish. There is no minimum length limit on walleye. Sauger may not be harvested. The minimum length limit on northern pike is 26" with a daily bag limit of 2.
- **Partridge Crop Lake:** Hook and line fishing is open all year for all fish species except muskellunge, northern pike, lake sturgeon, trout, paddlefish and threatened or endangered fish. There is no minimum length limit on walleye. Sauger may not be harvested. The minimum length limit on northern pike is 26" with a daily bag limit of 2.
- **Partridge Lake:** Motor trolling is permitted. Hook and line fishing is open all year for all fish species except muskellunge, northern pike, lake sturgeon, trout, paddlefish and threatened or endangered fish. The minimum length limit on northern pike is 26" with a daily bag limit of 2. There is no minimum length limit on walleye. Sauger may not be harvested.
- Waupaca River (downstream from the dam at Weyauwega): Hook and line fishing is open all year for all fish species except muskellunge, northern pike, lake sturgeon, trout, paddlefish and threatened or endangered fish. There is no minimum length limit on walleye. Sauger may not be harvested. The minimum length limit on northern pike is 26" with a daily bag limit of 2.
- White Lake: Motor trolling is permitted.
- Wolf River: Hook and line fishing is open all year for all fish species except muskellunge, northern pike, lake sturgeon, trout, paddlefish and threatened or endangered fish. Lake sturgeon season is closed all year. There is no minimum length limit on walleye. Sauger may not be harvested. The minimum length limit on northern pike is 26" with a daily bag limit of 2.

## WAUSHARA

The county-wide daily bag limit on catfish is 25, of which only 2 may be flathead catfish.

- Bean's Lake: ••.
- **Fox River:** Hook and line fishing is open all year for all fish species except muskellunge, northern pike, lake sturgeon, trout, paddlefish and threatened or endangered fish. There is no minimum length limit on walleye. Sauger may not be harvested. Motor trolling is permitted. Lake sturgeon season is closed all year.
- \* Hartford Lake: The minimum length limit on largemouth and smallmouth bass is 18" with a daily bag limit of 1. The daily bag limit on panfish is 10 in total.
- Lake Poygan: Motor trolling is permitted. There is no minimum length limit on walleye. Sauger may not be harvested. Closed all year to hook and line fishing for lake sturgeon. Hook and line fishing is open all year for all fish species except muskellunge, northern pike, lake sturgeon, trout, paddlefish and threatened or endangered fish.
- ☆ Long Lake (S7, T20, R12E): There is no open season on muskellunge. The minimum length limit on northern pike is 32" with a daily bag limit of 1.
- **Pine River (downstream from the dam at Poysippi):** Hook and line fishing is open all year for all fish species except muskellunge, northern pike, lake sturgeon, trout, paddlefish and threatened or endangered fish. There is no minimum length limit on walleye. Sauger may not be harvested.

- **Pumpkinseed Creek:** Hook and line fishing is open all year for all fish species except muskellunge, northern pike, lake sturgeon, trout, paddlefish and threatened or endangered fish. There is no minimum length limit on walleye. Sauger may not be harvested.
- Round Lake (S35, T20N, R11E): There is no minimum length limit on largemouth and smallmouth bass and the daily bag limit is 3, but bass from 14" to 18" may not be kept, and only one fish over 18" is allowed.
- Willow Creek (downstream from the dam at Auroraville): Hook and line fishing is open all year for all fish species except muskellunge, northern pike, lake sturgeon, trout, paddlefish and threatened or endangered fish. There is no minimum length limit on walleye. Sauger may not be harvested.

#### WINNEBAGO

The county-wide daily bag limit on catfish is 25, of which only 2 may be flathead catfish.

- Fox River: There is no minimum length limit on walleye or sauger from the De Pere Dam upstream to the Neenah-Menasha Dam.. Sauger may not be harvested above the Neenah-Menasha Dam. Motor trolling is permitted. Hook and line fishing is open all year for all fish species except muskellunge, northern pike, lake sturgeon, trout, paddlefish and threatened or endangered fish. Lake sturgeon season is closed all year.
- Little Lake Butte des Morts: •. Motor trolling is permitted. There is no minimum length limit on northern pike with a daily bag limit of 5. There is no minimum length limit on walleye.
- **Pumpkinseed Creek:** Hook and line fishing is open all year for all fish species except muskellunge, northern pike, lake sturgeon, trout, paddlefish and threatened or endangered fish. There is no minimum length limit on walleye. Sauger may not be harvested.
- Rush Lake: Motor trolling is permitted.
- Winnebago Pool Lakes (includes Winnebago, Butte des Morts, Winneconne, and Poygan): Motor trolling is permitted. There is no minimum length limit on walleye. Sauger may not be harvested. Hook and line fishing is open all year for all fish species except muskellunge, northern pike, lake sturgeon, trout, paddlefish and threatened or endangered fish.
- Wolf River: There is no minimum length limit on walleye. Sauger may not be harvested. Hook and line fishing is open all year for all fish species except muskellunge, northern pike, lake sturgeon, trout, paddlefish and threatened or endangered fish. Lake sturgeon season is closed all year.

#### WOOD

Wood County is in the ceded territory (see page 8 for additional ceded territory information).

- Yellow River (downstream from the Hwy 54 dam at Dexterville): ←. There is a 15" minimum length limit on walleye and sauger, but fish from 20" through 28" may not be kept and only one fish over 28" is allowed.
  - Hook and line fishing is open all year for all fish species except muskellunge, lake sturgeon, trout, paddlefish and threatened or endangered fish.
  - ☆ identifies quality fishing opportunity

**Open Seasons, Length Limits, and Bag Limits GENERAL INLAND WATERS**  \*Remember: Also check the Special Regulations - Listed by County section, the Great Lakes and Boundary Waters tables, and the Tributary Streams to Green Bay and Lake Michigan table.

FISH SPECIES — species not listed have no open season.	<b>OPEN SEASON</b> (all dates inclusive)	<b>DAILY LIMIT</b>	MINIMUM
LARGEMOUTH BASS AND SMALLMOUTH BASS			
Northern Zone (see map on page 8)	May 1 - June 18	0 (catch and release)	se)
	June 19 - March 6	5 in total	14 inches
Other inland waters	May 1 - March 6	5 in total	14 inches
ROCK, YELLOW (STRIPED) AND WHITE BASS	open all year	anone	none
ANFISH:           BLUEGILL, PUMPKINSEED, SUNFISH, CRAPPIE AND YELLOW PERCH	open all year	25 in total	none
BULLHEADS AND ROUGH FISH (see definition on page 12)	open all year	none	none
CATFISH (CHANNEL, FLATHEAD)	open all year	10 in total	none
CISCO AND WHITEFISH	open all year	25 pounds plus one more fish of either species in total	none
MUSKELLUNGE (INCLUDES HYBRIDS)			
Northern Zone: Inland waters north of U.S. Hwy 10 (excluding Wisconsin-Michigan boundary waters)	May 29 - Nov 30	Ι	34 inches
Southern Zone: Inland waters south of U.S. Hwy 10	May 1 - Nov 30	1	34 inches
NORTHERN PIKE			

Northern Zone: Inland waters north of US Hwy 10 (excluding Wis-Mich. boundary waters)	May 1 - March 6	C)	none
Southern Zone: Inland waters south of US Hwy 10	May 1 - March 6	7	26 inches
PADDLEFISH (SPOONBILL CATFISH)	CLOSED all year - no fishing for paddlefish.	hing for paddlefish.	
RUFFE, WHITE PERCH AND GOBIES	CLOSED all year - one may be k for transport to a WDNR office.	CLOSED all year - one may be killed and possessed for transport to a WDNR office.	
LAKE STURGEON Chippewa River: West Fork downstream from Moose Lake Dam (Sawyer Co.) and East Fork (Ashland Co.) downstream to the confluence of the Mississippi River (Pepin Co.) inleuding sloughs, bayous, and flowages. Flambeau River: N Fork from Turtle-Flambeau Dam (Iron Co.) and S Fork (Price Co.) downstream to the confluence with the Chippewa River (Rusk Co.) including sloughs, bayous, and flowages. ButternutLake (Price Co.) Jump River from the North and South Forks to the confluence with the Chippewa River (Rusk Co.); Yellow Lake, Little Yellow Lake, Danbury Flowage, Yellow River from Yellow Lake downstream to the Danbury Dam (Burnett Co.).	Sept. 4 - Oct. 15 (Lake sturgeon taken with hook and line must be registered. See page 5 for more information).	1 per season	50 inches
Wisconsin River from the Wisconsin Dells Dam downstream	Sept.4 - Oct. 15	1 per season	70 inches
Other inland waters	No Open Season	0	0
SHOVELNOSE STURGEON Lower Wisconsin River from the Prairie du Sac Dam downstream	Open all year	σ	none
All other inland waters	CLOSED all year - no fisl	CLOSED all year - no fishing for shovelnose sturgeon	
WALLEYE AND SAUGER (INCLUDES HYBRIDS) Walleye waters in the ceded territory (see page 8) may have lower bag limits. Check posted signs or inquire at DNR field offices.	May 1 - March 6	5 in total	15 inches
TROUT AND SALMON - see the 2004-2005 Trout Regulations and Guide or the Lake Superior, Lake Michigan and Tributary Streams tables on pages 55 - 61.	ior, Lake Michigan and T	ributary Streams tables on pa	ges 55 - 61.

WISCONSIN - MICHIGAN BOUNDARY WATERS			
Includes the Brule, Menominee and Montreal rivers and their sloughs and flowages; that portion of Green bay at the mouth of the Menominee River between the "government pier" or break wall on the south and the "lighthouse pier" or breakwall on the north and a line connecting the eastern-most points of those breakwaters on the east; and Basin, Big, Big Bateau, Crampton, Crystal, Cyrus, Lac Vieux Desert, Little Presque Isle, Mamie, Mill, Norwood, Plum, Roach, Smoky, State Line, Tenderfoot and West Bay lakes.	loughs and flowages; that ak wall on the south and th those breakwaters on the thamie, Mill, Norwood, Ple	portion of Green ie "lighthouse pi sast; and Basin, E um, Roach, Smol	bay at the mouth er" or breakwall Sig, Big Bateau, <b>vy, State Line</b> ,
FISHING RESTRICTIONS ON WISCONSIN—MICHIGAN BOUNDARY WATERS • Each angler may fish with a total of three baits, lures or hooks.	WATERS		
• You may not take more than the daily bag limit of fish in a single day. The possession limit or maximum number of fish you may have in your possession AT ANY TIME is the SAME as the daily bag limit.	ossession limit or maximum num	lber of fish you may h	ave in your possession
• Goldfish, alewife and live crayfish may not be possessed or used for bait on Wisconsin—Michigan boundary waters.	t on Wisconsin-Michigan bounds	ary waters.	
<ul> <li>All ice fishing shelters must be removed from Wisconsin-Michigan boundary waters by March 15.</li> </ul>	ıdary waters by March 15.		
<b>G</b> • It is illegal to fish using any method other than hook and line within 200 feet of any fishway, lock or dam.	t of any fishway, lock or dam.		
Motor trolling is permitted on Wisconsin-Michigan boundary waters except Vilas County boundary waters, where motor trolling is prohibited.	Vilas County boundary waters, wi	here motor trolling is	prohibited.
<ul> <li>Wisconsin residents need a Wisconsin fishing license and a Michigan resident needs a Michigan fishing license to fish these waters. Residents of other states need a nonresident license from Wisconsin or Michigan. Regulations on these waters differ between the two states. You must obey the regulation of the state in which you are fishing. Wisconsin license holders must have a valid Great Lakes Trout and Salmon stamp privilege (except with a two-day Sports Fishing License) to fish trout or salmon in the Menominee River from the Hattie Street Dam downstream to the eastern end of the breakwalls in</li> </ul>	nt needs a Michigan fishing licens on these waters differ between the lid Great Lakes Trout and Salmon n the Hattie Street Dam downstrea	se to fish these waters two states. You must stamp privilege (exc am to the eastern end	. Residents of other t obey the regulation of ept with a two-day of the breakwalls in
Green Bay.			
FISH SPECIES	<b>OPEN SEASON</b> (all dates inclusive)	DAILY LIMIT	MINIMUM LENGTH
LARGEMOUTH AND SMALLMOUTH BASS All boundary waters	May1- June 18	0 (catch and release)	elease)
	June19 - Nov. 30	5 in total	14 inches
MUSKELLUNGE (INCLUDES HYBRIDS) Some waters may have larger minimum length limits. Look for signs and inquire locally.	May 15 - Nov. 30	1	40 inches

NORTHERN PIKE	May 1- March 1	5	none
YELLOW PERCH, WHITE BASS, YELLOW (STRIPED) BASS, CRAPPIE, BLUEGILL AND PUMPKINSEED (SUNFISH)	open all year	25 in total	none
TROUT AND SALMON Smoky Lake, Montreal and Menominee Rivers from their mouths upstream to the first dam	open all year	5 in total	10 inches
Brule River upstream from Hwy 2	April 24 - Sept. 30	5 in total	brook trout 8 inches brown trout 12 inches
Brule river downstream from Hwy 2 and other Wisconsin-Michigan boundary waters	April 24 - Sept. 30	5 in total	7 inches
<b>LAKE STURGEON</b> (Lake sturgeon taken with hook and line must be tagged and registered. See page 6 for more information.)	Sept. 4 - Nov. 1	1 per season	70 inches
WALLEYE AND SAUGER (INCLUDES HYBRIDS) Some waters may have lower bag limits. Look for signs and inquire locally. In lakes	May1 - March 1	5 in total	15 inches
In rivers and their flowages	March 2 - April 30	1	15 inches
	May 1 - March 1	5 in total	15 inches
RUFFE	no open season—one may be killed and possessed for transport to a WDNR office	lled and possessed for th WDNR office	ransport to a
CATFISH	open all year	10	none
ALL OTHER SPECIES	open all year	none	none

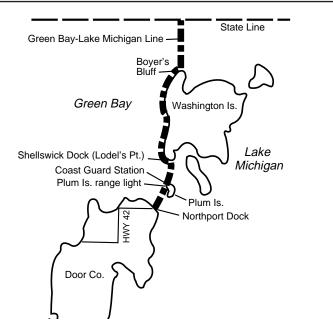
WISCONSIN - MINNESOTA BOUNDARY WATERS			
Applies to the stretch of the Mississippi River shared by Wisconsin and Minnesota lying between the Burlington Northern and Santa Fe railroad tracks on the Wisconsin side of the river and the Chicago, Milwaukee, St. Paul, and Pacific railroad tracks on the Minnesota side of the river, including Lake Pepin and Lake St. Croix; the St. Croix River from the Burlington Northern railroad bridge at Prescott north to the point where the river is no longer a boundary between Wisconsin and Minnesota; and the St. Louis River, including St. Louis Bay, Superior Bay, Allouez Bay, Kimballs Bay, Little Pokegama Bay, and Pokegama Bay.	nsin and Minnesota lying t the Chicago, Milwaukee, S Croix; the St. Croix River fr er a boundary between Wis balls Bay, Little Pokegama	between the Burlington it. Paul, and Pacific railr rom the Burlington Nort consin and Minnesota; Bay, and Pokegama Ba	Northern and oad tracks on the hern railroad and the St. Louis y.
FISHING RESTRICTIONS ON WISCONSIN—MINNESOTA BOUNDARY WATERS	<b>DARY WATERS</b>		
<ul> <li>Goldfish and alewife may not be possessed or used for bait. Live crayfish may be used for bait on the Mississippi River ONLY— not on other Wisconsin-Minnesota boundary waters.</li> </ul>	ayfish may be used for bait on	the Mississippi River ONL	$\mathbf{Y}$ — not on other
• It is illegal to fish using any method other than hook and line within 200 feet of any fishway, lock or dam on the Mississippi River and within 200 feet of	) feet of any fishway, lock or dan	n on the Mississippi River ar	nd within 200 feet of
<ul> <li>Motor trolling IS permitted on Wisconsin-Minnesota boundary waters.</li> </ul>			
• Wisconsin residents need a Wisconsin fishing license and Minnesota residents need a Minnesota license to fish in these boundary waters. Residents of	sidents need a Minnesota license	to fish in these boundary wa	aters. Residents of
other states need a nonresident license from Wisconsin or Minnesota. <b>Regulations on these waters may differ between states. You must obey the</b> regulations of the state in which you are fishing.	egulations on these waters may	<i>y</i> differ between states. You	ı must obey the
<ul> <li>Fishing is prohibited within 300 feet below the Red Wing Dam and Alma Dam from March 1 through April 30 and within 300 feet below the Onalaska Dam from March 15 through April 25.</li> </ul>	a Dam from March 1 through A	pril 30 and within 300 feet b	elow the Onalaska
• Ice fishing: Anglers' names must be prominently displayed on ice fishing shelters (portable or otherwise) in the WI/MN boundary waters.	g shelters (portable or otherwise)	) in the WI/MN boundary wa	aters.
FISH SPECIES Species not listed are governed by inland regulations (pages 48-49)	<b>OPEN SEASON</b> (all dates inclusive)		
LARGEMOUTH AND SMALLMOUTH BASS St. Louis R. and the St. Croix R. downstream of the St. Croix Falls Dam	May 29 - March 1	5 in total	14 inches
St. Croix R. upstream of the St. Croix Falls Dam	May 29 - Sept.12 Sept. 13 - March 1	5 in total 0 (catch & release only)	14 inches
Mississippi R.	open all year	5 in total	14 inches
<b>CATFISH (CHANNEL and FLATHEAD)</b> St. Louis R. and the St. Croix R. downstream to Hwy. 10 at Prescott	open all year	10 in total	none
Mississippi R.	open all year	25 in total	none

MUSKELLUNGE (INCLUDES HYBRIDS) St.Louis R., St. Croix R. and Mississippi R. below Prescott	May 29 - March 1	1	40 inches
NORTHERN PIKE St. Croix R. downstream to Hwy 10 at Prescott	May 1 - March 1	L	
Mississippi R.	open all year	C	none
St. Louis R.	May 15 - March 1	2	none
YELLOW PERCH, ROCK BASS, CRAPPIE	open all year	25 of each	none
BLUEGILL, AND PUMPKINSEED (SUNFISH)	open all year	25 in total	none
WHITE BASS AND YELLOW BASS	open all year	25 in total	none
LAKE STURGEON (Lake sturgeon taken with hook and line must be tagged and registered. See page 6 for more information.) Mississippi R., St. Louis R., and St. Croix R. upstream from the St. Croix Falls Dam	closed all year		
St. Croix R. downstream from the St. Croix Falls Dam	Sept. 4- October 15	1 per season	50 inches
SHOVELNOSE STURGEON All Wisconsin—Minnesota boundary waters above the Red Wing Dam on the Mississippi River, St. Louis River, and St. Croix River.	closed all year		
All Wisconsin—Minnesota boundary waters below the Red Wing Dam on the Mississippi R.	open all year	10	none
WALLEYE AND SAUGER (INCLUDES HYBRIDS) St. Croix R. downstream to Hwy. 10 at Prescott	May 1 - March 1	6 in total	
St. Louis R.	May 15 - March 1	2 in total	15 :
Mississippi R.	open all year	6 in total	12 Inches for walleye
RUFFE, WHITE PERCH, AND GOBIES	closed all year—one may b WDNR office	closed all year—one may be killed and possessed for transport to a WDNR office	insport to a
TROUT AND SALMON—see 2004-2005 Trout Regulations and Guide			

WISCONSIN - IOWA BOUNDARY WATERS (MISSISSIPPI RIVER)	S (MISSISSIPPI RIVER	()	
Any person holding a hook and line license issued by either lowa or Wisconsin may fish in waters of the Mississippi River lying between the Chicago, Milwaukee, and St. Paul railroad tracks on the lowa side of the river and the Burlington Northern and Sante Fe railroad tracks lying on the Wisconsin side of the river including all sloughs, bay, and backwaters.	ther lowa or Wisconsin may f the lowa side of the river and ughs, bay, and backwaters.	ish in waters of the Mis the Burlington Norther	sissippi River lying between n and Sante Fe railroad tracks
FISHING RESTRICTIONS ON WISCONSIN-IOWA BOUNDARY WATERS	<b>DARY WATERS</b>		
<ul> <li>Goldfish and alewife may not be possessed or used for bait in the Mississippi River. Live crayfish are legal to use.</li> <li>It is illegal to fish using any method other than hook and line within 200 feet of any fishway, lock or dam on the Mississippi River.</li> <li>Motor trolling is permitted on the Mississippi.</li> </ul>	in the Mississippi River. <b>Live cra</b> vithin 200 feet of any fishway, locl	<b>yfish are legal to use.</b> k or dam on the Mississipp	River.
<ul> <li>Wisconsin residents need a Wisconsin fishing license and Iowa residents need an Iowa license to fish in these boundary waters. Residents of other states need a nonresident license from Wisconsin or Iowa. Regulations on these waters may differ between states. You must obey the regulations of the state in which you are fishing.</li> </ul>	t residents need an Iowa license to hese waters may differ between (	fish in these boundary wat states. You must obey the	rs. Residents of other states need a regulations of the state in which
FISH SPECIES Species not listed governed by inland regulations (pages 48-49)	OPEN SEASON	DAILY LIMIT	MINIMUM LENGTH
LARGEMOUTH AND SMALLMOUTH BASS	open all year	5 in total	14 inches
CATFISH (CHANNEL and FLATHEAD)	open all year	none	none
NORTHERN PIKE	open all year	5	none
YELLOW PERCH, ROCK BASS, CRAPPIE	open all year	25 of each	none
BLUEGILL, AND PUMPKINSEED (SUNFISH)	open all year	25 in total	none
WHITE BASS AND YELLOW BASS	open all year	25 in total	none
LAKE STURGEON	closed all year-there is no fishing for lake sturgeon	fishing for lake sturgeon	
SHOVELNOSE STURGEON	open all year	none	none
WALLEYE AND SAUGER (INCLUDES HYBRIDS)	open all year	6 in total	none for sauger; 15 inches for walleye Pool 12 only: 20"-27" no harvest only 1 fish over 27" may be kept

## TRIBUTARY STREAMS TO GREEN BAY & LAKE MICHIGAN

Tributary streams to Green Bay and Lake Michigan are defined as the Little River from its confluence with the Oconto River upstream to the Highway 141 bridge, the Kewaunee River and its tributaries (except Little Scarboro Creek, Scarboro Creek, Roger Creek, and Casco Creek), the Milwaukee River upstream to the Hwy 60 Grafton dam in the village of Grafton, and tributaries of the Milwaukee River upstream to the first dam or lake, the Menomonee River from its confluence with the Milwaukee River upstream to the Lepper Dam in the village of Menomonee Falls and tributaries of the Menomonee River upstream to the first dam or lake, the Pike River and its tributaries, streams flowing into the Fox River downstream of the DePere Dam, and all other streams and ditches upstream from their mouths to the first dam or lake. (The Menominee River, Wisconsin/Michigan boundary waters, see p. 50, and the Fox River upstream to the DePere Dam, Lake Michigan, see p. 58, are not considered tributary streams.)



"Green Bay" means those waters of Lake Michigan located to the west of the Green Bay-Lake Michigan Line. That line runs from Northport dock northeasterly to Plum Is. range light to the Plum Is. Coast Guard Station to Shellswick Dock (Lodell's PT.) on Washington Is. along the west shore of Washington Is. to Boyer's Bluff light then north to the State line.

"Green Bay" includes Green Bay, Sturgeon Bay, Sawyer Harbor, and the Sturgeon Bay Ship Canal located north and west of the center of the WPS power lines, and the Fox River from its mouth up to the dam at DePere.

FISHING RESTRICTIONS ON TRIBUTARY STREAMS TO GREEN BAY & LAKE MICHIGAN	<b>GREEN BAY &amp; LAKE MICHIGAN</b>
• Alewife may be used as bait in tributaries, rivers, and ditches upstream to the	Special open season for Green Bay tributaries - the following
first dam or lake. Live crayfish may not be possessed while fishing on the	stream sections are open year round for all species except muskel
tributaries.	lunge, lake sturgeon, lake trout, largemouth and smallmouth bass
<ul> <li>Motor trolling is not permitted on the tributaries except in Racine County.</li> </ul>	and yellow perch (however, tributaries to these stream sections an
• No hook and line fishing at night —From October 1 to the first Saturday of the	not open all year): Duck Creek (Brown Co.), from the first dam
following May hook and line fishing is prohibited from one-balf hour after	above the Pamperin Park tootbridge (Village of Howard) down-
the most time and most particular further and most (new Sinth and	etraam to Green Barr Sumino Divor (Bround Co) from the CTI

- Noted to mug is not permuted on the modulences except in recurse county.
   No hook and line fishing at night —From October 1 to the first Saturday of th following May, hook and line fishing is prohibited from one-half hour after sunset to one-half hour before sunrise in the tributaries. This restriction DOES NOT apply to the Oconto River and its tributaries and the Peshtigo River, from the most downstream railroad bridge at the NE 1/4 of the NE 1/4 section 30, township 30 north, range 23 east, (Peshtigo City Garage) downstream to the moth.
- •Hook size restriction —From October 1 to the first Saturday of the following May, you may not use hooks that have a gape size larger than one-half inch from point to shank in tributaries.
- You must have a fishing license and a valid Great Lakes Trout and Salmon stamp privilege or a two-day Sports Fishing License to fish for trout and salmon in the tributaries (up to the first dam or lake).
  - All other statewide general fishing restrictions apply (see pages 6-9).
- Smelt and suckers: See the 2004-2005Wisconsin Spearing and Netting Regulations for regulations on dipnetting smelt and suckers in the tributaries.
- Green Bay; Little River (Oconto Co.), from the Highway 141 bridge including tributaries to the above streams, from their mouth up to the species on all other Green Bay and Fox River tributaries and ditches, downstream to the Oconto River; Little River (Marinette Co.), from River (Marinette Co.), from the Peshtigo dam downstream to Green elare stream to the Fox River; Little Suamico River (Oconto Co.), from (Oconto Co.), from the CTH "J" bridge downstream to Green Bay; ss. stream to Green Bay; Suamico River (Brown Co.), from the CTH с (Brown Co.), from the CTH "XX" (Hoffman Road) bridge downthe CTH "J" bridge downstream to Green Bay; Pensaukee River "HS" bridge (Velp Ave.) downstream to Green Bay; East River Oconto River (Oconto Co.), from the Stiles dam downstream to the Rader Road bridge downstream to Green Bay; and Peshtigo Bay. (NOTE: there is no hook and line fishing allowed for any irst dam or lake from March 8 - April 30).

FISH SPECIES	OPEN SEASON (all dates inclusive)	DAILY LIMIT	
	(ALIGNIATI GAMP III)		
FISH SPECIES NOT LISTED BELOW			
Tributaries to Green Bay	May 1 - March 6*	none	none
Tributaries to Lake Michigan	open all year	none	none
LARGEMOUTH AND SMALLMOUTH BASS			
Tributaries to Green Bay	May 1 - March 6	5 in total	14 inches
Tributaries to Lake Michigan north of Hwy. 29 (Door &	May 1 - June 18	Catch & Release only	
Kewaunee Co.)	June 19 - March 6	5 in total	14 inches
Tributaries to Lake Michigan south of Hwy. 29	May 1 - March 6	5 in total	14 inches

WALLEYE AND SAUGER (INCLUDES HYBRIDS)			
Tributaries to Green Bay	May 1 - March 6*	3 in total	none
Tributaries to Lake Michigan	open all year	5 in total	15 inches
MUSKELLUNGE (INCLUDES HYBRIDS)			
Tributaries north of Hwy. 10 (located in the counties of Marinette,	May 29 - Nov. 30	1	50 inches
Oconito, Drown, Door, Newaunee and Manitowoc)			
Tributaries south of Hwy. 10 (located in the counties of Manitowoc, Sheboygan, Ozaukee, Milwaukee, Racine and Kenosha)	May 1 - Nov. 30	1	34 inches
BLUEGILL, PUMPKINSEED, SUNFISH, YELLOW PERCH, & CRAPPIE			
Tributaries to Lake Michigan	open all year except yellow perch	25 in total but only 5	none
		may be yellow perch	
Tributaries to Green Bay	May 1 - March 6* except yellow perch which is open May 20 - March 15	25 in total but only 10 may be yellow perch	none
NORTHERN PIKE			
Tributaries to Green Bay	May1 - March 6*	5	none
North of US Hwy. 10 (except the Manitowoc River)	open all year	5	none
South of US Hwy. 10 (including the Manitowoc River)	open all year	2	26 inches
LAKE STURGEON	NO OPEN SEASON		
RUFFE AND GOBIES	No open season - one may be killed & possessed for transport to a WDNR office	ssed for transport to a WDN	IR office
WHITE PERCH			
Tributaries to Lake Michigan	open all year		
Tributaries to Green Bay	May 1 - March 6*		IIOIIE
CATFISH (see page 19 for Brown County)			
Tributaries to Lake Michigan	open all year	10	none
Tributaries to Green Bay	May 1 - March 6*	10	none
LAKE TROUT	Mar 1 - Oct. 31	2	10 inches
OTHER TROUT AND SALMON		5 in total; only 2 may	
Tributaries to Lake Michigan	open all year	be lake trout during the	10 inches
Tributaries to Green Bay	May1 - March 6*	lake trout open season	

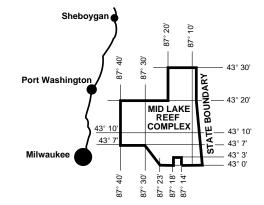
 $\ast$  Except see "Special open season for Green Bay tributaries" p. 56

## LAKE MICHIGAN

Includes the Bay of Green Bay, the Fox River upstream to the DePere dam, Sturgeon Bay, other bays to Lake Michigan and Green Bay. See pages 55-57 for regulations for the tributary streams to Green Bay and Lake Michigan.

#### FISHING RESTRICTIONS ON LAKE MICHIGAN WATERS

• Lake trout may not be possessed while fishing within the area indicated on the map:



- Goldfish may not be possessed or used for bait. Alewife and live crayfish may be used for bait on Lake Michigan.
- All ice fishing shelters must be removed by March 15 on Green Bay and Lake Michigan.
- Motor trolling is permitted on Lake Michigan.
- You must have a fishing license and a Great Lakes trout and salmon stamp privilege or a valid two-day Sports Fishing License to fish for trout and salmon in Lake Michigan.
- Smelt and suckers: See the 2004-2005 Wisconsin Spearing and Netting Regulations for regulations on taking smelt and suckers with nets and spears.
- All other statewide fishing restrictions apply (see pages 6-9).

### See map on page 55 for Green Bay-Lake Michigan Line.

<b>FISH SPECIES</b> Species not listed are governed by inland fishing regulations (pages 48-49).	OPEN SEASON (all dates inclusive)	DAILY LIMIT	MINIMUM LENGTH
LARGEMOUTH AND SMALLMOUTH BASS Within one-fourth mile of all islands in the Town of Washington Island	July 1 - March 6	5 of each	12 inches
Other L. Michigan waters	May 1 - March 6	5 in total	14 inches
MUSKELLUNGE (INCLUDES HYBRIDS)			

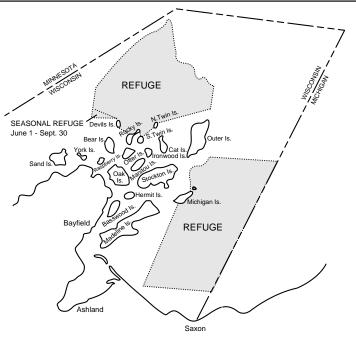
North of Waldo Boulevard, Manitowoc	May 29 - Nov. 30	1	50 inches
South of Waldo Boulevard, Manitowoc	May 1- Nov. 30	1	34 inches
NORTHERN PIKE North of Waldo Boulevard, Manitowoc	open all year	5	none
South of Waldo Boulevard, Manitowoc	open all year	2	26 inches
BLUEGILL, PUMPKINSEED, SUNFISH, YELLOW PERCH, AND CRAPPIE	open all year for bluegill, sunfish and crappie	25 in total	
YELLOW PERCH in Green Bay and the Fox River	May 20 - March 15	10	none
YELLOW PERCH in Lake Michigan	June 16 - April 30	5	
LAKE STURGEON	NO OPEN SEASON		
WALLEYE AND SAUGER (INCLUDES HYBRIDS) Fox River from its mouth upstream to the dam at DePere	March 8 - April 30	1	28 inches
	May 1- March 6	3 in total	none
L. Michigan Waters North of Waldo Boulevard, Manitowoc	open all year	3 in total	none
L. Michigan Waters South of Waldo Boulevard, Manitowoc	open all year	5 in total	15 inches
RUFFE AND GOBIES	NO OPEN SEASON- one may be killed and possessed for transport to a WDNR office.	be killed and possessed for office.	or transport to a
WHITE PERCH	open all year	none	none
LAKE TROUT			d
Mid Lake Reef Complex (see map above)	NO OPEN SEASON	0	0
Other L. Michigan Waters	Open March 1 - Oct. 31 CLOSED rest of the year	2	10 inches
OTHER TROUT AND SALMON	open all year	5 in total; only 2 may be lake trout during the lake trout	10 inches
		орен зеазон	

## LAKE SUPERIOR

Includes bays and harbors (except Allouez Bay, Superior Bay, St. Louis Bay Little Pokegama Bay, Pokegama Bay, and Kimballs Bay are considered boundary waters and are regulated by Wisconsin-Minnesota boundary water regulations). See the trout regulation pamphlet for regulations that apply to trout (including steelhead) and salmon caught from streams flowing into Lake Superior. Fish species not listed here are governed by general inland fishing regulations (pages 48-49) except for the St. Louis River, which is governed by Wisconsin-Minnesota boundary water regulations (pages 52-53).

#### **Fishing Restrictions on Lake Superior Waters**

- No fishing is allowed in the refuge indicated on the map. Specific descriptions of refuge boundaries are available at the Bayfield DNR Office, Box 589, 141 S. Third, Bayfield, WI 54814 (715/779-4035 ext. 15 or 16).
- Goldfish and alewife may not be possessed or used for bait in Lake Superior. Live crayfish may be used for bait on Lake Superior, but not on streams that flow into the lake.
- All ice fishing shelters must be removed from Lake Superior waters by March 15.
  - Motor trolling IS permitted on Lake Superior.
  - If you fish in Lake Superior waters that are under the jurisdiction of other states or Canada, make sure you have the appropriate fishing license first, and obey the fishing regulations issued by those states or provinces.
  - You must have a fishing license and a Great Lakes trout and salmon stamp privilege or a two-day Sports Fishing License to fish for trout and salmon in Lake Superior. You need an inland trout stamp privilege to fish for trout, including steelhead, in streams that flow into Lake Superior.
  - Smelt and other fish: See the 2004-2005 Wisconsin Spearing and *Netting Regulations* for regulations on taking smelt and other fish with nets and spears.



<b>FISH SPECIES</b> Species not listed governed by inland fishing regulations (pages 48-49)	<b>OPEN SEASON</b> (All dates inclusive)	DAILY LIMIT	MINIMUM LENGTH
LARGEMOUTH AND SMALLMOUTH BASS (includes Kakagon River and Slough)	May 1 - June 18	0 (catch and release)	
	June19 - March 6	1	22 inches
<b>NORTHERN PIKE</b> (may also be speared through the ice on Lake Superior) Lake Superior	open all year	2	26 inches
Tributaries and connected sloughs upstream to first dam or lake	May 1 - March 6	2	26 inches
YELLOW PERCH	open all year	25	none
LAKE STURGEON (Lake sturgeon taken with hook and line must be tagged and registered. See page 6 for more information.)	open all year	l per year	50 inches
WALLEYE AND SAUGER (INCLUDES HYBRIDS)	open all year		15 inches
Tributaries and connected sloughs	May1 - March 6	5 in total, only 1 over 20 inches	15 inches
RUFFE, WHITE PERCH AND GOBIES	no open season — one may	no open season — one may be killed and possessed for transport to a WDNR office	WDNR office
HERRING AND WHITEFISH (INCLUDES HYBRIDS)	open all year	10 in total	none
ткоит	Lake trout—December 1 through September 30; Other trout—open all year	10 in total. Only 5 may be salmon and 5 may be trout, of which only 1 may be rainbow trout, 1 may be a brook and only 3 may be lake trout with only 1 lake trout longer than 25 inches	Rainbow trout -26 inches; Brook trout- 20" other trout - 15"
SALMON (COHO, CHINOOK, PINK AND ATLANTIC)	open all year	5	none

# **New Fees Invested in Wisconsin Fisheries**

Thank you for choosing to fish in Wisconsin in 2004 – we've got a lot of lakes and rivers to fish and a lot of fish waiting to be caught. I'm sure you have noticed that some fishing license fees have increased. Almost all funding used for DNR fisheries management programs comes from license fees which have been the same for the last seven years. We haven't increased the size of our fisheries program, but our costs continue to rise through inflation. Also we need to complete some long overdue hatchery renovations. Last year we widely publicized the need for these fee increases to simply maintain our existing programs and received a lot of support from angling and hunting groups statewide and these changes were approved by the Legislature and Governor.

These fee increases will go directly back into fisheries management programs important to Wisconsin anglers – fully funding trout and warm water fish habitat improvement programs, continuing our nationally recognized wild trout stocking program, constructing fishing piers, increasing musky and walleye fingerling stocking, starting needed fish research studies, and filling many critical fish biologist and technician vacancies across the state. And we will begin renovation of our Wild Rose State Fish Hatchery which had serious water supply and infrastructure problems.

However, the fee increases were not intended to maintain all of our fisheries activities. While most important fisheries programs remain, the DNR fisheries program – like all of state government – is being asked to downsize. In 2003-04 we reduced programs by \$1.3 million and in 2004-05 we must permanently eliminate 8 fisheries positions. We cannot make these program reductions without some loss of services and anglers will see reduced stocking of domestic trout in Class II and III streams and cutbacks in staffing around the state.

Despite these changes, I hope that you'll agree that the cost of the fishing licenses are pretty small compared to all the other expenses associated with a fishing trip. And with all of the great fishing here in Wisconsin, that this investment in good resource management is worth the cost. Please enjoy your Wisconsin trout fishing and we'll see you on the water!

> Sincerely, Mike Staggs, Director Bureau of Fisheries Management and Habitat Protection



# TV Show for Kids

Into the Outdoors is DNR's Emmy Award winning TV show for kids. The half-hour program is hosted by kids who use the Internet to find other kids their age doing outdoor activities and learning about the environment. The show is linked to *EEK*!, DNR's web site for kids, and airs on weekend mornings. See local TV listings for times and stations.



Report Hunting and Fishing Violations Call 1-800-TIP-WDNR (847-9367) Toll Free Statewide ☆ 24-Hour ☆ Confidential US Cellular customers can dial #367 (#DNR)

(General information call (608) 266-2621 or your local DNR office)

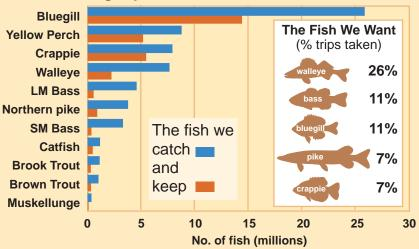


Mail-in survey was distributed to a subset of licensed anglers during the 2000-2001 season to collect information on Wisconsin anglers' habits and preferences<sup>1</sup>. Who are we? Where do we fish? What do we catch and keep? Read on...

**Who are we?** We are 1.33 million licensed anglers of all ages. Residents purchased about 77% of the licenses while nonresidents purchased 23%. License holders were 76% male and 24% female.

Where do we fish? We fish nearly three-quarters of the time on lakes, ponds, and reservoirs. The rest of the time is spent fishing on rivers, creeks, and flowages.

What do we catch? Wisconsin anglers prefer to fish for walleye and bass, but catch and keep more panfish —bluegill, yellow perch, and crappie (see below). The average angler fishes almost 2 hours per trip, catches about 3 fish, and keeps one of them.



Angler preference, catch, and harvest, 2000-2001

Source: McClanahan, Dee R. 2003. A statewide mail survey to estimate 2000-2001 angler catch, harvest, and effort in Wisconsin. M.S. Thesis. University of Wisconsin-St. Point. 98 p.

